



Florida Marine Debris Emergency Response Guide: Comprehensive Guidance Document

NOAA Marine Debris Program
National Oceanic and Atmospheric Administration
U.S. Department of Commerce
September 2022

Original Publication: June 2016
Revision: August 2022

Table of Contents

List of Acronyms	4
Definitions	6
1. Introduction.....	13
1.1. Purpose	13
1.2. Scope of <i>Guide</i>	13
1.3. <i>Guide</i> Maintenance	14
2. Incident Waterway Debris in Florida	15
2.1. Foreseeable Waterway Debris Incidents in Florida	15
2.2. Prominent Debris Types	16
3. Florida Waterway Debris Response Flowchart	19
4. Roles and Responsibilities	21
4.1. Local Governments	21
4.2. State Agencies	22
4.3. Federal Agencies	28
4.4. Tribal Governments.....	33
4.5. Private Landowners	33
4.6. Volunteer and Non-Governmental Organizations.....	33
4.7. Florida Waterway Debris Response Maps	34
5. Permitting and Compliance Requirements in Florida	39
5.1. State Requirements.....	39
5.2. Federal Requirements	41
5.3. Permitting and Compliance for Waterway Debris Removal in Florida Handout.....	46
6. Florida Waterway Debris Response Needs	48
6.1. Response Challenges	48
6.2. Recommended Actions.....	48
6.2.1. Funding and Policy.....	49
6.2.2. Pre-event Data and Research	49
6.3. Additional Resources	50
7. References	51
8. Appendices	57
8.1. Contact Information	57
8.2. Response Capabilities	62
8.3. Coastal County Waterway Debris Information	65
8.4. Select Agency Authorities.....	66
8.4.1. Local Government Authorities	66
8.4.2. State Agency Authorities	66
8.4.3. Federal Agency Authorities.....	67
8.5. Florida Legislation Applicable to Waterway Debris Response.....	69

List of Acronyms

ACP	Area Contingency Plan
ADV	Abandoned and Derelict Vessel
APHIS	Animal and Plant Health Inspection Service
BMP	Best Management Practice
BSEE	Bureau of Safety and Environmental Enforcement
CBRA	Coastal Barrier Resources Act
CBRS	John H. Chafee Coastal Barrier Resources System
C&D	Construction and Demolition Debris
CEMP	Comprehensive Emergency Management Plan
CERCLA	Comprehensive Environmental Response, Compensation, and Liability Act (Superfund)
DEP	Florida Department of Environmental Protection
DRAT	District Response Advisory Team (of USCG)
EFH	Essential Fish Habitat
EOC	Emergency Operations Center
EPA	U.S. Environmental Protection Agency
ERMA	Environmental Response Management Application
ERP	Environmental Resource Program (of DEP)
ESA	Endangered Species Act
ESF	Emergency Support Function
ESI	Environmental Sensitivity Index
ESO	Ecological Services Office (of USFWS)
EWP	Emergency Watershed Protection
FCMP	Florida Coastal Management Program (of DEP)
FDACS	Florida Department of Agriculture and Consumer Services
FDEM	Florida Division of Emergency Management
FEMA	Federal Emergency Management Agency
FIND	Florida Inland Navigation District
FKNMS	Florida Keys National Marine Sanctuary
FLSART	Florida State Agricultural Response Team
FOSC	Federal On-Scene Coordinator
FWC	Florida Fish and Wildlife Conservation Commission
FWRI	Fish and Wildlife Research Institute (of FWC)
GATOR	Geospatial Assessment Tool for Operations and Response (of FDEM)
GIS	Geographic Information System
GRP	Geographic Response Plan
HHM	Household Hazardous Material
HHW	Household Hazardous Waste
IC	Incident Commander
LIDAR	Light Detection and Ranging
NASA	National Aeronautics and Space Administration
NCP	National Oil and Hazardous Substances Pollution Contingency Plan
NEPA	National Environmental Policy Act
NERR	National Estuarine Research Reserve
NMFS	National Marine Fisheries Service (also known as NOAA Fisheries)
NOAA	National Oceanic and Atmospheric Administration
NPS	National Park Service

NRC	National Response Center
NRCS	Natural Resources Conservation Service
NRT	Navigation Response Team (of NOAA)
NWR	National Wildlife Refuge (of USFWS)
OCS	Outer Continental Shelf
OER	Office of Emergency Response (of DEP)
ROV	Remotely Operated Vehicle
RP	Responsible Party
SERT	State Emergency Response Team
SHPO	State Historic Preservation Office
SLERC	Submerged Lands and Environmental Resources Coordination (of DEP)
SOSC	State On-Scene Coordinator
SSC	Scientific Support Coordinator
SUPSALV	U.S. Navy Supervisor of Salvage and Diving
USACE	U.S. Army Corps of Engineers
USCG	U.S. Coast Guard
USFWS	U.S. Fish and Wildlife Service
WCIND	West Coast Inland Navigation District
WMD	Water Management District
WRT	Waterborne Response Team

Definitions

Abandoned property – All tangible personal property that does not have an identifiable owner and that has been disposed on public property in a wrecked, inoperative, or partially dismantled condition or has no apparent intrinsic value to the rightful owner. The term includes derelict vessels as defined in s. 823.11(1) (Fla. Stat. § 705.101(3)).

Acute waterway debris incident – An incident that results in the release of large amounts of waterway debris. This may include natural incidents such as severe storms or anthropogenic incidents such as maritime disasters.

Aquatic preserve – Any and all of those areas which are exceptional areas of sovereignty lands and the associated water body so designated in Part II of Chapter 258, F.S., including all sovereignty lands, title to which is vested in the Board, and such other lands as the Board may acquire or approve for inclusion by the Legislature. These areas also include the water column over such lands, which have been set aside to be maintained in an essentially natural or existing condition of indigenous flora and fauna and their supporting habitat and the natural scenic qualities and amenities thereof (Fla. Admin. Code R. 18-20.003(43)).

Area contingency plan (ACP) – Reference document prepared by an Area Committee for the use of all agencies engaged in responding to environmental emergencies in a defined geographic area. The purpose of the ACP is to define the roles, responsibilities, resources and procedures necessary to address oil and hazardous substance incidents. An ACP also encompasses the processes for development and management of Geographic Response Plans. For Florida, there are five ACPs based on U.S. Coast Guard Sector and include *Alabama, Mississippi, Northwest Florida Coastal Area Contingency Plan* (ACP; Sector Mobile), *West Central Florida ACP* (Sector St. Petersburg), *Florida Keys Area Contingency Plan* (Sector Key West), *Southeast Florida ACP* (Sector Miami) and *Northeast and Eastern Central Florida ACP* (Sector Jacksonville; U.S. Coast Guard [USCG], 2017; USCG, 2014; USCG, 2012a; USCG, 2018; USCG, 2012b).

At-risk vessel – A vessel that has been observed with indicators leading a law enforcement officer to believe it may become a derelict vessel in the near future. “At-Risk” vessels are entered and tracked in a database by law enforcement officers (Florida Fish and Wildlife Conservation Commission [FWC], 2020a).

Biological waste – Solid waste that causes or has the capability of causing disease or infection and includes biomedical waste, animals that died from disease, and other wastes capable of transmitting pathogens to humans or animals (Fla. Admin. Code R. 62-701.200(9)).

Channel – A trench, the bottom of which is normally covered entirely by water, with the upper edges of its sides normally below water (Fla. Admin. Code R. 18-21.003(15)).

Chemical, biological, radiological and nuclear-contaminated debris – Debris contaminated by chemical, biological, radiological, or nuclear materials (Federal Emergency Management Agency [FEMA], 2018).

Coastal zone (ACP coastal zone) – U.S. Coast Guard area of responsibility for response under the National Contingency Plan, with geographic boundaries defined in the U.S. Coast Guard Sector Area Contingency Plans (ACP; USCG, 2012a; USCG 2012b; USCG, 2014; USVG 2017; USCG, 2018).

Coastal zone (under Florida Coastal Management Program) – Florida’s coastal zone includes the entire state. However, local governments eligible to receive coastal management funds are limited to those Gulf and Atlantic coastal cities and counties which include or are contiguous to state water bodies where marine species of vegetation constitute the dominant plant community (National Oceanic and Atmospheric Administration [NOAA], 2012).

Construction and demolition debris (C&D) – Components of buildings and structures, such as lumber and wood, gypsum wallboard, glass, metal, roofing material, tile, carpeting and other floor coverings, window coverings, pipe, concrete, asphalt, equipment, furnishings, and fixtures (FEMA, 2018). Discarded materials generally considered to be not water soluble and non-hazardous in nature, including but not limited to steel, glass, brick, concrete, asphalt material, pipe, gypsum wallboard, and lumber, from the construction or destruction of a structure as part of a construction or demolition project or from the renovation of a structure. The term includes rocks, soils, tree remains, trees, and other vegetative matter that normally results from land clearing or land development operations for a construction project; clean cardboard, paper, plastic, wood, and metal scraps from a construction project; except as provided in Section 403.707(9)(j), F.S., yard trash and unpainted, non-treated wood scraps from sources other than construction or demolition projects; scrap from manufacturing facilities that is the type of material generally used in construction projects and that would meet the definition of construction and demolition debris if it were generated as part of a construction or demolition project (Fla. Admin. Code R. 62-701.200(24)).

Derelict vessel – A vessel that is left, stored, or abandoned:

1. In a wrecked, junked, or substantially dismantled condition upon any public waters of this state.
2. At a port in this state without the consent of the agency having jurisdiction thereof.
3. Docked, grounded, or beached upon the property of another without the consent of the owner of the property (Fla. Stat. § 823.11(1)(b)).

Electronic waste (e-waste) – Electronics that contain hazardous materials, such as computer monitors, televisions, cell phones, and batteries (FEMA, 2018).

Eligible applicant – Entities who may receive public assistance reimbursement funding from the Federal Emergency Management Agency under the Stafford Act. Eligible applicants include state and territorial governments, Indian Tribal Governments, local governments, local governments and private nonprofit organizations that serve a public function and have the legal responsibility to remove the debris (FEMA, 2018).

Eligible debris – Debris that is a direct result of a major disaster declared by the President, in the designated disaster area and whose removal is necessary to eliminate the immediate threat to life, public health and safety, or improved property (FEMA, 2018). The Florida Department of Environmental Protection’s Office of General Council issues incident-specific Emergency Final Orders which may include additional information regarding eligible debris for individual events.

Emergency (FEMA definition) – Any occasion or instance for which, in the determination of the President, federal assistance is needed to supplement state and local efforts and capabilities to save lives and to protect property and public health and safety, or to lessen or avert the threat of a catastrophe in any part of the United States (42 U.S.C. § 5122(1)).

Emergency (NOAA Fisheries definition) – A situation involving an act of God, disasters, casualties, national defense or security emergencies, etc., and includes response activities that must be taken to prevent imminent loss of human life or property (NOAA, 2020a).

Emergency (U.S. Army Corps of Engineers definition) – For emergency permitting, a situation which would result in an unacceptable hazard to life, a significant loss of property, or an immediate, unforeseen, and significant economic hardship if corrective action requiring a permit is not undertaken within a time period less than the normal time needed to process the application under standard procedures (33 C.F.R. § 325.2(e)(4)).

Emergency support function (ESF) – Mechanism for grouping functions most frequently used to provide federal support to states and federal-to-federal support, both for declared disasters and emergencies under the Stafford Act and for non-Stafford Act incidents. The state of Florida also uses a functional approach that groups types of assistance into state ESFs and assigns corresponding state agencies to each ESF in the *State of Florida 2020 Comprehensive Emergency Management Plan* as prepared by the Florida Division of Emergency Management (FEMA, 2008; Florida Division of Emergency Management [FDEM], 2020).

Environmental sensitivity index (ESI) map – Maps produced by the National Oceanic and Atmospheric Administration that are a compilation of information about coastal shoreline sensitivity, biological resources, and human use resources. This information is used in planning to create cleanup strategies before an accident occurs so that authorities are prepared to take action in the event of such a spill (USCG, 2017).

Federally maintained waterways and channels – A waterway that has been authorized by Congress, and which U.S. Army Corps of Engineers operates and maintains for general (including commercial and recreational) navigation.

Garbage – All kitchen and table food waste, and animal or vegetative waste that is attendant with or results from the storage, preparation, cooking, or handling of food materials (Fla. Admin. Code R. 62-701.200(34)).

Geographic response plan (GRP) – Geographic maps which are part of the Area Contingency Plans for oil spills to water. They include response strategies tailored to a specific beach, shore, or waterway and are designed to minimize impacts on sensitive resources threatened by a spill (USCG, 2017).

Hazard to navigation – An obstruction, usually sunken, that presents sufficient danger to navigation so as to require expeditious, affirmative action such as marking, removal, or re-definition of a designated waterway to provide for navigational safety (33 C.F.R. § 64.06).

Hazardous substance – (A) any substance designated pursuant to section 311(b)(2)(A) of the Federal Water Pollution Control Act, (B) any element, compound, mixture, solution, or substance designated pursuant to section 9602 of this title, (C) any hazardous waste having the characteristics identified under or listed pursuant to section 3001 of the Solid Waste Disposal Act (but not including any waste the regulation of which under the Solid Waste Disposal Act has been suspended by Act of Congress), (D) any toxic pollutant listed under section 307(a) of the Federal Water Pollution Control Act, (E) any hazardous air pollutant listed under section 112 of the Clean Air Act, and (F) any imminently hazardous chemical substance or mixture with respect to which the Administrator has taken action pursuant to section 7 of the Toxic Substances Control Act. The term

does not include petroleum, including crude oil or any fraction thereof which is not otherwise specifically listed or designated as a hazardous substance under subparagraphs (A) through (F) of this paragraph, and the term does not include natural gas, natural gas liquids, liquefied natural gas, or synthetic gas usable for fuel (or mixtures of natural gas and such synthetic gas) (42 U.S.C. § 9601(14)).

Hazardous waste – Regulated under the Resource Conservation and Recovery Act and contains properties that make it potentially harmful to human health or the environment. A waste that appears on one of the four hazardous waste lists in Title 40 of the Code of Federal Regulations Part 261 or exhibits at least one of the following four characteristics: ignitability, corrosivity, reactivity, or toxicity (FEMA, 2018).

Household hazardous waste/material (HHW/HHM) – Hazardous products and materials that are used and disposed of by residential consumers, including some paints, stains, varnishes, solvents, pesticides, and other products or materials containing volatile chemicals that catch fire, react, or explode under certain circumstances, or that are corrosive or toxic (FEMA, 2018).

Improved property – Any structure, facility, or equipment that was built, constructed, or manufactured. Examples include buildings, levees, roads, and vehicles. Land used for agricultural purposes is not improved property, nor are vacant lots, forests, heavily wooded areas and unused areas (44 C.F.R. § 206.221(d)).

Incident waterway debris – See definition for [Waterway debris](#).

Infectious waste – Waste capable of causing infections in humans and can include contaminated animal waste, human blood, blood products, medical waste, pathological waste, and discarded sharp objects (needles, scalpels, or broken medical instruments; FEMA, 2018).

Inland zone (ACP inland zone) – U.S. Environmental Protection Agency area of responsibility for response under the National Contingency Plan, with geographic boundaries defined in the U.S. Coast Guard Sector Area Contingency Plans (ACP; USCG, 2012a; USCG, 2012b; USCG, 2014; USCG, 2017; USCG, 2018).

Major disaster – Any natural catastrophe (including any hurricane, tornado, storm, high water, wind-driven water, tidal wave, tsunami, earthquake, volcanic eruption, landslide, mudslide, snowstorm, or drought), or, regardless of cause, any fire, flood, or explosion, in any part of the United States, which in the determination of the President causes damage of sufficient severity and magnitude to warrant major disaster assistance under this Act to supplement the efforts and available resources of states, local governments and disaster relief organizations in alleviating the damage, loss, hardship, or suffering caused thereby (42 U.S.C. § 5122(2)).

Marine debris – Any persistent solid material that is manufactured or processed and directly or indirectly, intentionally or unintentionally, disposed of or abandoned into the marine environment or Great Lakes (33 U.S.C. § 1956(3)).

Mean high water – The average height of the high tides over a 19-year period. For shorter periods of observation, “mean high water” means the average height of the high waters after corrections are applied to eliminate known variations and to reduce the result to the equivalent of a mean 19-year value (Fla. Admin. Code R. 18-21.003(37)).

Mean high water line – The intersection of the local elevation of mean high water with the shore. Mean high water line along the shore of land immediately bordering on navigable waters is recognized and declared to be the boundary between the foreshore owned by the state of Florida in its sovereign capacity and the uplands subject to private ownership. However, no provision of this rule shall be deemed to impair the title to privately owned submerged lands validly alienated by the state of Florida or its legal predecessors (Fla. Admin. Code R. 18-21.003(38)).

National Contingency Plan (NCP) – Federal regulation (National Oil and Hazardous Substances Pollution Contingency Plan) that defines the authorities and responsibilities of designated federal agencies for responding to releases of oil, pollutants, and hazardous substances (U.S. Environmental Protection Agency [EPA], 2019).

Natural waterway – A waterway that is not improved or maintained (FEMA, 2018).

Navigable (state definition) – A water that is sufficiently deep or wide to provide passage for vessels (Florida Department of Environmental Protection [DEP], n.d.-a).

Navigable waterways – Navigable waterways include both those waterways which are federally maintained and those waterways which are not federally maintained. U.S. Army Corps of Engineers defines navigable waters of the United States as those waters that are subject to the ebb and flow of the tide and/or are presently used, or have been used in the past, or may be susceptible for use to transport interstate or foreign commerce. A determination of navigability, once made, applies laterally over the entire surface of the waterbody, and is not extinguished by later actions or events which impede or destroy navigable capacity (33 C.F.R. § 2.36; 33 C.F.R. § 329.4).

Oil – Oil of any kind or in any form, including, but not limited to, petroleum, fuel oil, sludge, oil refuse, and oil mixed with wastes other than dredged spoil (33 U.S.C. § 1321(a)(1)).

Ordinary high water line – The boundary between state-owned submerged lands and the adjacent uplands along non-tidal waterbodies (DEP, n.d.-a).

Outer continental shelf (OCS) – The submerged lands, subsoil, and seabed, lying between the seaward extent of the States' jurisdiction and the seaward extent of federal jurisdiction. The OCS is subject to the jurisdiction and control of the federal government (Bureau of Ocean Energy Management, n.d.).

Pollutant or contaminant – Includes, but not be limited to, any element, substance, compound, or mixture, including disease-causing agents, which after release into the environment and upon exposure, ingestion, inhalation, or assimilation into any organism, either directly from the environment or indirectly by ingestion through food chains, will or may reasonably be anticipated to cause death, disease, behavioral abnormalities, cancer, genetic mutation, physiological malfunctions (including malfunctions in reproduction) or physical deformations, in such organisms or their offspring; except that the term “pollutant or contaminant” shall not include petroleum, including crude oil or any fraction thereof which is not otherwise specifically listed or designated as a hazardous substance under subparagraphs (A) through (F) of paragraph (14) and shall not include natural gas, liquefied natural gas, or synthetic gas of pipeline quality (or mixtures of natural gas and such synthetic gas) (42 U.S.C. § 9601(33)).

Private channel – A channel that is dredged or maintained by private entities to provide access to or from such locations as private residences, marinas, yacht clubs, vessel repair facilities, or revenue-generating facilities (Fla. Admin. Code R. 18-21.003(48)).

Public channel – A channel that is constructed or maintained by a public entity such as a federal or state agency, local government, or inland navigation district listed in Chapter 374, F.S., or that is part of a public navigation project, public water management project, or a deepwater port listed in Section 403.021(9)(b), F.S. (Fla. Admin. Code R. 18-21.003(52)).

Public property – Lands and improvements owned by the Federal Government, the state, the county or a municipality and includes sovereignty submerged lands located adjacent to the county or municipality, buildings, grounds, parks, playgrounds, streets, sidewalks, parkways, rights-of-way, and other similar property (Fla. Stat. § 705.101(5)).

Public waters – See definition for [State waters](#).

Putrescent debris – Debris that will decompose or rot, such as animal carcasses and other fleshy organic matter (FEMA, 2018).

Putrescible waste – Solid waste that contains organic matter capable of being decomposed by microorganisms and of such a character and proportion as to be capable of attracting or providing food for birds. The term does not include uncontaminated yard trash or clean wood (Fla. Admin. Code R. 62-701.200(91)).

Range – A permanent or temporary area or volume of land, sea, or airspace within or over which orbital, suborbital, or atmospheric vehicles are tested or flown (National Aeronautics and Space Administration [NASA], 2018).

Recoverable waterway debris – Generally any documented vessel, vehicle, recreational vehicle or shipping container traceable to an owner (U.S. Army Corps of Engineers [USACE], 2010).

Riparian rights – Those rights incident to lands bordering upon navigable waters, as recognized by the courts and common law (Fla. Admin. Code R. 18-21.003(61)).

Severe marine debris event (NOAA definition) – An atypically large amount of marine debris caused by a natural disaster, including a tsunami, flood, landslide, or hurricane, or other source (33 U.S.C. § 1956(6)).

Shoreline – The mean or ordinary high water line (Fla. Admin. Code R. 18-20.003(62)).

Stafford Act – The Robert T. Stafford Disaster Relief and Emergency Assistance Act, as amended, provides the authorities and funding for federal support to state and local entities in responding to Presidential major disaster and emergency declarations (U.S. Department of Homeland Security, 2019).

Sovereignty lands – See definition for [Sovereignty submerged lands](#).

Sovereignty submerged lands (Sovereignty lands, State-owned submerged lands) – Those lands including but not limited to, tidal lands, islands, sand bars, shallow banks, and lands waterward of the ordinary or mean high water line, beneath navigable fresh water or beneath

tidally-influenced waters, to which the State of Florida acquired title on March 3, 1845, by virtue of statehood, and which have not been heretofore conveyed or alienated. For purposes of this chapter sovereignty submerged lands shall include all submerged lands title to which is held by the Board (Fla. Admin. Code R. 18-21.003(65)).

State-owned submerged lands – See definition for [Sovereignty submerged lands](#).

State seaward boundary – Florida’s seaward boundary in the Gulf of Mexico is 3 marine leagues (9 nautical miles) and is 3 geographic miles (3 nautical miles) into the Atlantic Ocean or to the edge of the Gulf Stream, whichever is the greater distance (F.L. Const. art. II, § 1, pt. (a); DEP, 2018a).

State waters (Public waters, Waters of this state) – Any navigable waters of the United States within the territorial limits of this state, the marginal sea adjacent to this state and the high seas when navigated as a part of a journey or ride to or from the shore of this state, and all the inland lakes, rivers, and canals under the jurisdiction of this state (Fla. Stat. § 327.02(47)).

Tidally influence waters (Tidal waters) – Areas subject to the ebb and flow of the tide.

Unclaimed vessel – An undocumented vessel, including its machinery, rigging, and accessories, which is in the physical possession of a marina, garage, or repair shop for repairs, improvements, or other work with the knowledge of the vessel owner and for which the costs of such services have been unpaid for more than 90 days after the date written notice of the completed work is given by the marina, garage, or repair shop to the vessel owner (Fla. Stat. § 327.02(45)).

Vegetative debris – Whole trees, stumps, trunks, branches, limbs, and other leafy material (FEMA, 2018).

Vehicles and vessels (FEMA definition) – Vehicles and vessels damaged, destroyed, displaced, or lost as a result of a disaster. These vehicles and vessels may eventually be abandoned because of the damage incurred or because the original owners have relocated. Vehicles and vessels may be classified as debris if they block public access and critical facilities (FEMA, 2018).

Vessel – Synonymous with boat as referenced in s. 1(b), Art. VII of the State Constitution and includes every description of watercraft, barge, and airboat, other than a seaplane on the water, used or capable of being used as a means of transportation on water (Fla. Stat. § 327.02(46)).

Waters of this state – See definition for [State waters](#).

Waterway debris (Incident waterway debris) – Any solid material, including but not limited to vegetative debris and debris exposed to or that has the potential to release oil, hazardous substances, pollutants or contaminants, that enters a waterway following an acute incident and poses a threat to the natural or man-made environment. This may include shoreline and wetland debris and debris in some inland, non-tidal waterways.

White goods – Discarded household appliances such as refrigerators, freezers, air conditioners, heat pumps, ovens, ranges, washing machines, dryers, and water heaters. May contain refrigerants, mercury, or compressor oils that must be removed before disposal (FEMA, 2018). Inoperative and discarded refrigerators, ranges, washers, water heaters, freezers, and other similar domestic and commercial large appliances (Fla. Admin. Code R. 62-701.200(133)).

1. Introduction

1.1 Purpose

The purpose of this document is to improve preparedness for response and recovery operations following an acute waterway debris incident on the Gulf or Atlantic coast of Florida. The term acute waterway debris incident is used to generally describe an incident—either natural or anthropogenic—that results in the release of large amounts of waterway debris. This document outlines existing response structures at the local, state, and federal levels to facilitate a coordinated, well-managed, and immediate response to waterway debris incidents impacting the state of Florida.

Individual organization roles and responsibilities are presented in text form as well as in a consolidated one-page [flowchart](#) which functions as a decision tree for waterway debris response. Additionally, organization jurisdictions are presented in a [map](#) in this document. A dynamic version of this jurisdiction map is also available [online](#) (NOAA, 2021). The document also includes an overview of permitting and compliance requirements that must be met before waterway debris removal work begins. This information is also synthesized in a one-page reference [handout](#).

Because all incidents are different, in reality some aspects of waterway debris response are subjective and not solely dependent on prevailing roles and authorities. This is especially true following a major, catastrophic, or unprecedented incident. This document seeks to capture the most likely response structure and actions with the understanding that flexibility is an inherent component of an effective response.

The *Florida Marine Debris Emergency Response Guide: Comprehensive Guidance Document (Guide)* serves as a complete reference for Florida incident waterway debris response. The accompanying *Field Reference Guide* only includes the most pertinent information for quick reference in the field and during emergency response operations.

1.2 Scope of Guide

The *Guide* addresses potential acute waterway debris incidents affecting Florida’s coastline. For purposes of this document, the term waterway debris (or incident waterway debris) is used in lieu of the term marine debris. In 33 U.S.C. § 1956(3), marine debris is defined as any persistent solid material that is manufactured or processed and directly or indirectly, intentionally or unintentionally, disposed of or abandoned into the marine environment or Great Lakes. Although vegetative debris is not included in the legal definition for marine debris, Florida stakeholders have identified it as a common debris stream of concern following disasters in the state. To account for both marine debris and vegetative debris in this document, the term waterway debris is used and includes any solid material, including but not limited to vegetative debris and debris exposed to or that has the potential to release oil, hazardous substances, pollutants or contaminants, that enters a waterway following an acute incident and poses a threat to the natural or man-made environment. This may include shoreline and wetland debris and debris in some inland, non-tidal waterways. This *Guide* specifically addresses waterway debris resulting from acute episodic incidents, such as disaster debris, and may not apply to chronic waterway debris issues.

1.3 *Guide* Maintenance

This *Guide* is a living document and is subject to change as additional information becomes available and updates are needed. The *Guide* will be maintained by the National Oceanic and Atmospheric Administration's (NOAA) Marine Debris Program in coordination with federal, state, and local stakeholders. Contact information will be verified annually, and the *Guide* will undergo a formal review every three years. The *Comprehensive Guidance Document* and subsequent versions will be posted on the NOAA Marine Debris Program website at <https://marinedebris.noaa.gov/> (NOAA, 2020d).

2. Incident Waterway Debris in Florida

2.1 Foreseeable Waterway Debris Incidents in Florida

Because of its unique location bordering both the Gulf of Mexico and Atlantic Ocean, Florida is particularly vulnerable to hazards that could result in an acute waterway debris incident. Thirty-five of the state's 67 counties border either the Atlantic or Gulf of Mexico and are home to 75% of the state's population (FDEM, 2018). Florida has 1,350 miles of general coastline and over 8,000 miles of tidal inlets, bays, and waterways (FDEM, 2018). These coastal areas and waterways are home to ecologically-sensitive natural areas including coral reefs, seagrass meadows and mangrove forests and are also vital to the state's economy. In 2018, international trade moving through Florida's 15 public seaports was valued at \$87.3 billion, and the state accommodated 16.8 million cruise ship passengers (Florida Ports Council, 2020).

Coastal counties and low-lying areas are especially vulnerable to the impacts of severe weather and associated waterway debris. Forty percent of all hurricanes that strike the U.S. make landfall in Florida, and the state has the highest number of thunderstorm occurrences in the nation (FDEM, 2012). Table 1 includes an overview of Florida's overall vulnerability to natural and anthropogenic hazards that could result in a release of waterway debris. Vulnerability is based on a summary of frequency, probability, and magnitude (FDEM, 2018). The natural hazards with the highest vulnerability are floods, severe storms, and tropical cyclones. Detailed hazard risk analyses and local information can be found in the *Enhanced State Hazard Mitigation Plan* and in county local mitigation strategies (FDEM, 2018).

Table 1. Overall vulnerability (based on summary of frequency, probability, and magnitude) to natural and anthropogenic hazards that could result in a release of waterway debris in Florida (Florida Division of Emergency Management, 2018).

		Overall Vulnerability		
		Low	Medium	High
Hazard	Flood			X
	Hazardous Materials		X	
	Radiological		X	
	Seismic	X		
	Severe Storm			X
	Terrorism			X
	Transportation Incidents			X
	Tropical Cyclone			X
	Tsunami	X		
	Winter Storm and Freeze		X	

2.2 Prominent Debris Types

Some agency authorities are dependent on both the location and type of debris. Therefore, response to debris in Florida waterways may vary depending on the debris type to be removed. Primary debris types generated after a disaster as defined by the Federal Emergency Management Agency (FEMA; FEMA, 2018) include the following:

- Chemical, biological, radiological, and nuclear-contaminated
- Construction and demolition (C&D)
- Electronic waste (e-waste)
- Hazardous waste
- Household hazardous waste/material (HHW/HHM)
- Infectious waste
- Putrescent debris
- Soil, mud, and sand
- Vegetative debris
- Vehicles and vessels
- White goods

A description of each debris type is included in the [Definitions](#) section of this document. While it is difficult to predict the exact mix of waterway debris that will be generated after a disaster, different types of hazard incidents generally result in different debris types. Table 2 includes an overview of typical debris streams for several natural hazards. Although Table 2 only covers natural hazards, man-made hazards such as an accident during waterway commerce are also concerns.

Anthropogenic hazards are highly variable in both quantity and type of waterway debris released.

Table 2. Typical debris streams for different types of hazard incidents. Data adapted from Federal Emergency Management Agency, 2007.

		Typical Debris Streams								
		Construction & Demolition	Hazardous Waste	Household Hazardous Waste	Personal Property/ Household Items	Putrescent	Soil, Mud, and Sand	Vegetative	Vehicles and Vessels	White Goods
Disaster Type	Earthquakes	X		X	X		X			X
	Floods	X	X	X	X	X	X	X	X	X
	Hurricanes	X	X	X	X	X	X	X	X	X
	Ice Storms			X				X		
	Tornadoes	X	X	X	X	X		X	X	X
	Tsunamis	X	X	X	X	X	X	X	X	X

The type and quantity of waterway debris generated after a disaster is highly dependent on land use and existing infrastructure along Florida waterways. For example, protected undeveloped areas near Everglades National Park are likely to generate vegetative debris, while developed beachfront properties in Miami Beach are likely to generate C&D debris. A land cover map for Florida is depicted in Figure 1 and illustrates the distribution of land use types in the state, including developed lands. Increased development in the floodplain will increase the likelihood of waterway debris following a natural hazard event. Figure 2 depicts the relative marine debris risk (for storm-generated anthropogenic debris) for Florida's west coast based upon assumed storm wind speed and surge, the distribution of on-shore infrastructure likely to generate debris and the historical likelihood of tropical storm exposure (NOAA, 2013). This NOAA study shows a direct correlation between developed lands and relative marine debris risk. Although the study did not include Florida's Atlantic coast, one can infer that areas with increased development have an increased risk of storm-generated marine debris.

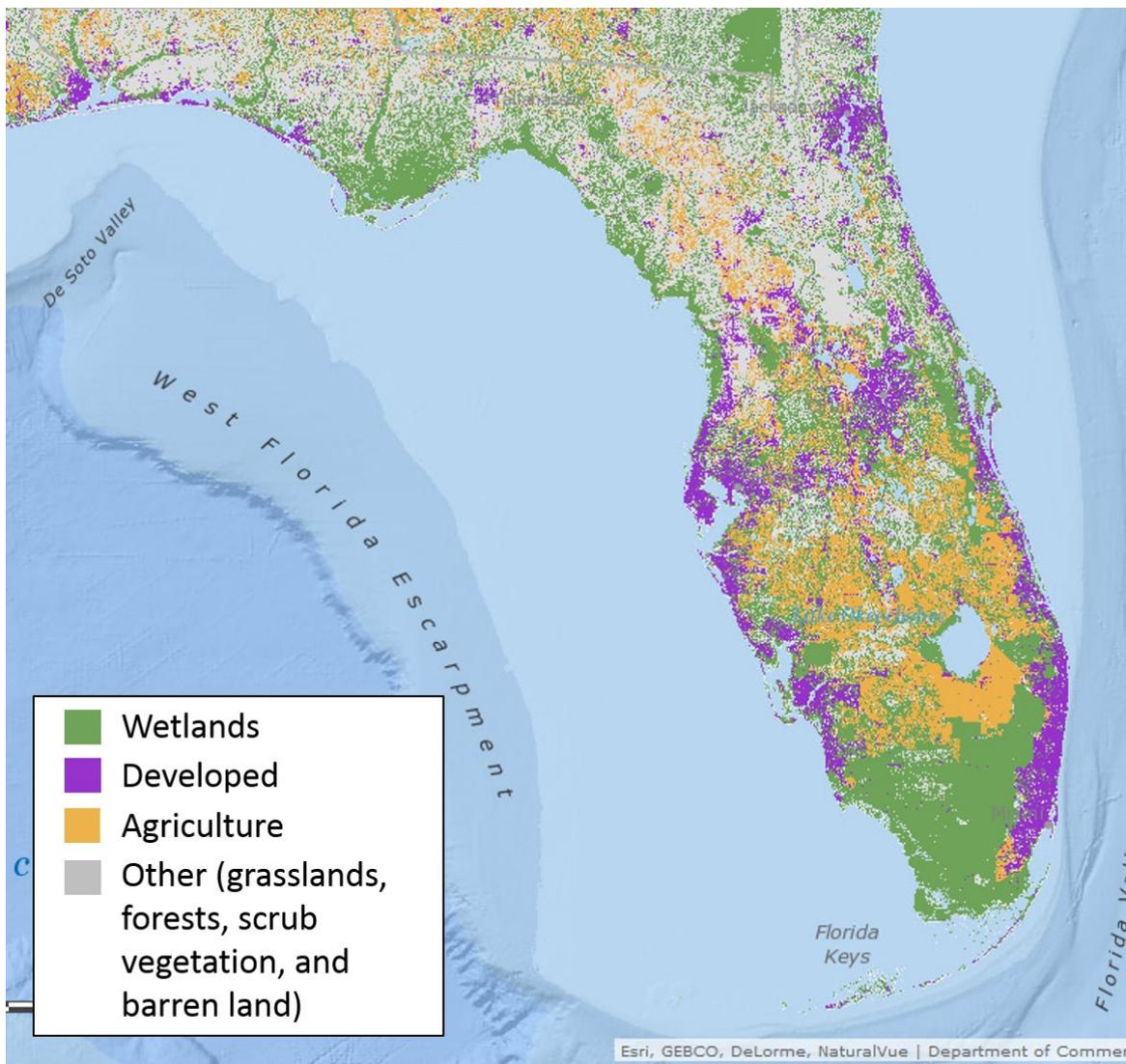


Figure 1. Land cover map for the state of Florida (National Oceanic and Atmospheric Administration, 2018).

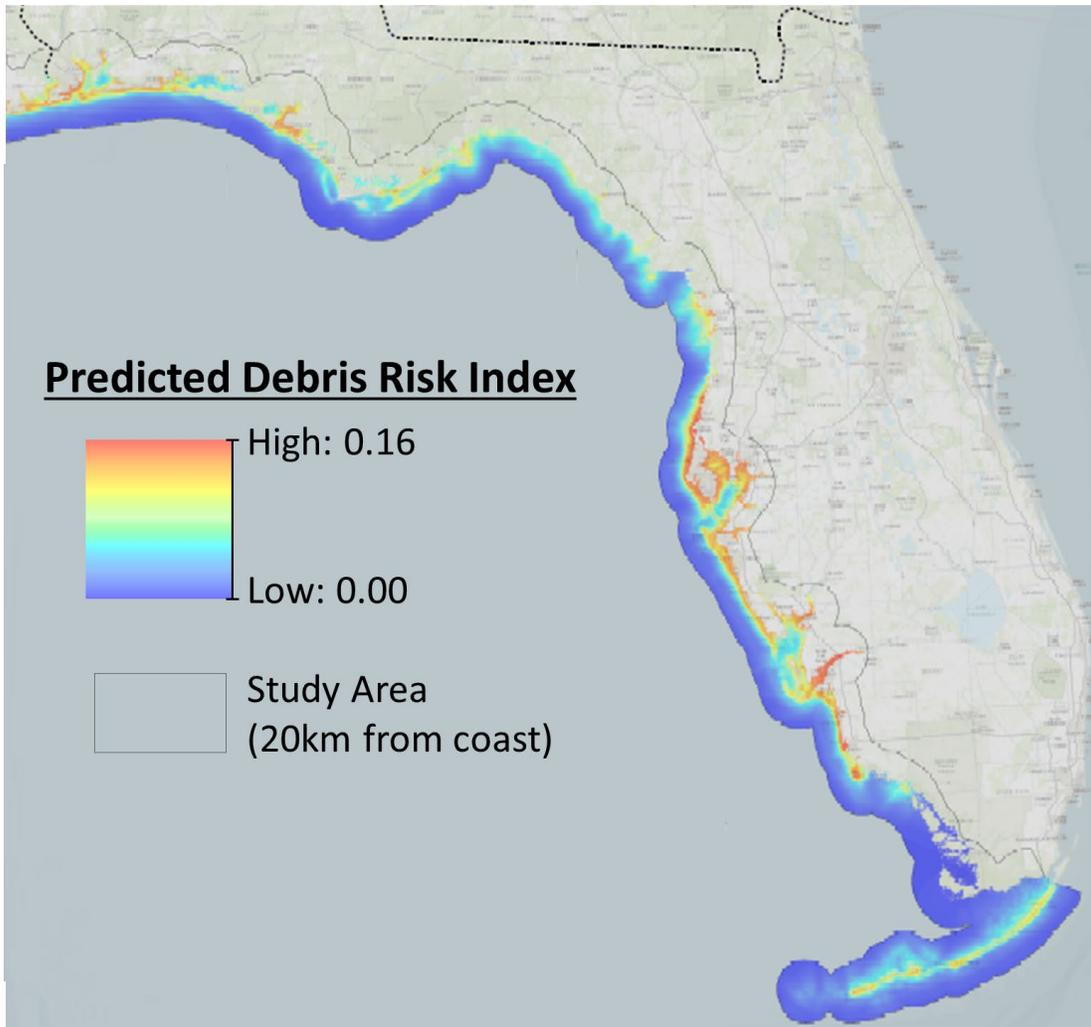


Figure 2. Relative marine debris risk for storm-generated anthropogenic waterway debris on the west coast of Florida (National Oceanic and Atmospheric Administration, 2013).

3. Florida Waterway Debris Response Flowchart

The “Florida Waterway Debris Response Flowchart” provides a visual one-page representation of organization roles and responsibilities. The flowchart functions as a decision tree for waterway debris response with color-coded endpoints. Yellow endpoints represent response to waterway debris that is exposed to or has the potential to release oil, hazardous substances, pollutants, or contaminants. Blue endpoints represent response to waterway debris that is not exposed to and does not have the potential to release oil, hazardous substances, pollutants, or contaminants. Endpoints within the green shaded area indicate that response may occur under Robert T. Stafford Disaster Relief and Emergency Assistance Act (Stafford Act) authorities and/or funding.

The intent of the flowchart is to outline the most likely response structure with the understanding that flexibility is an inherent component of an effective response. For detailed information regarding individual organization roles and responsibilities, see [Section 4](#). Select agency authorities are presented in [Appendix 8.4](#).

Florida Waterway Debris Response Flowchart

START →

Is waterway debris in a USACE federally maintained waterway or channel, or immediately adjacent thereto?

Yes No

Is waterway debris exposed to or does it have the potential to release oil or hazardous substances?

Yes No

Debris in federally maintained waterway (pollution threat)

- Report to NRC 1-800-424-8802
- Removal authorized under NCP.
- USCG oversees response by RP. If vessel with no RP, USCG removes pollution threat (battery, oil) and USACE removes vessel.

Debris in federally maintained waterway

USACE removes waterway debris, or oversees removal by RP

Is waterway debris on private property?

No Yes

Debris on private property

Refer to homeowner insurance policy and check for EWP eligibility at bottom right of page. *After a Stafford Act declaration, FEMA typically does not provide funding unless removal is necessary to mitigate a health and safety hazard and is in the public interest.*

Is waterway debris in federal waters (beyond 3 n. mi. on east coast or 9 n.mi. on west coast) or on federal lands?

No Yes

Is debris exposed to or does it have the potential to release oil or hazardous substances?

No Yes

Debris in federal waters or on federal lands

- Federal lands: Federal lands on Florida's coast are owned by NPS, USFWS, U.S. Navy and U.S. Air Force who are responsible for debris removal on their lands.
- Federal waters: No federal agency actively removes waterway debris in federal waters unless it is a pollution threat or in a USACE federally maintained waterway or channel

Is waterway debris a direct result of a major disaster declared by the President?

Yes No

Is debris a direct result of an NRCS State Conservationist declared disaster, located in non-tidal waters, and does removal meet all NRCS EWP eligibility criteria? *See criteria at bottom right of page.*

Yes No

Debris eligible for NRCS EWP funding

NRCS funds removal by eligible sponsor under EWP program. Cost share is typically 75% NRCS, 25% sponsor.

Is debris located in non-tidal waters and does removal meet all NRCS EWP eligibility criteria? *See criteria at bottom right of page.*

No Yes

Is waterway debris located in the designated disaster area?

Yes No

Eligibility Determination by FEMA: Made on case-by-case discretionary basis in coordination with eligible applicant, state and other federal agencies. Is removal necessary to eliminate the immediate threat to life, public health and safety, or improved property?

If an applicant has legal responsibility for maintenance of a navigable waterway, removal and disposal of debris that obstructs the passage of vessels is eligible to a maximum depth of 2 feet below the low-tide draft of the largest vessel that utilized the waterway prior to the incident. Any debris below this zone is not eligible unless it is necessary in order to remove debris extending upward into an eligible zone. (See FEMA Public Assistance Program and Policy Guide FP 104-009-2)

Yes No

Stafford Act Declaration

Is waterway debris exposed to or does it have the potential to release oil or hazardous substances?

Yes No

- Report to State Watch Office 1-800- 320-0519 and NRC 1-800-424-8802
- FEMA funds may be used if not at pre-existing site under NCP. If RP is known, must apply insurance proceeds first.
- If FEMA funds are not used, removal authorized under NCP**
- Response managed at lowest jurisdictional level capable of handling the removal: Local → State → Federal
- If state-led response, DEP OER leads response and FWC provides scientific support
- If federal assistance required, USCG or EPA oversees response by RP. Generally, response led by USCG in ACP Coastal Zone and by EPA in ACP Inland Zone.
- During Stafford Act declarations, USCG/EPA retain authority to respond under the NCP without a request from local, state or tribal governments

If FEMA funds used

Has the state/local government demonstrated to FEMA that they lack the capability to perform or contract the debris removal work?

Yes No

FEMA Direct Federal Assistance

- FEMA mission assignment to another federal agency to perform or contract the debris removal work
- USACE typically disposes of building debris hazmat, such as household hazardous materials, orphaned hazardous materials and electronic goods under ESF3
- EPA or USCG typically lead hazardous waste disposal under ESF10

FEMA Public Assistance Funding

- Reimbursement to eligible applicant to remove and dispose of hazardous waterway debris using their own forces or contract labor
- Funding from FEMA to FDEM then to eligible applicant
- If state is eligible applicant, DEP OER leads response and FWC provides scientific support

FEMA Direct Federal Assistance

- FEMA mission assignment to another federal agency to perform or contract the debris removal work
- USACE typically leads eligible debris removal under ESF3

- ❖ FEMA provides funding but does not conduct debris removal work
- ❖ FEMA eligible applicants must have legal responsibility to remove the debris and include state and territorial governments, Indian Tribal Governments, local governments and private nonprofit organizations that serve a public function.
- ❖ Public Assistance cost share is typically 75% FEMA, 12.5% state, 12.5% applicant

FEMA Public Assistance Funding

- Reimbursement to eligible applicant to remove and dispose of waterway debris using their own forces or contract labor
- Funding from FEMA to FDEM then to eligible applicant

Is the waterway debris recoverable (traceable to an owner), i.e. a vessel with a Hull Identification Number?

No Yes

Has the state/local government demonstrated to FEMA that they lack the capability to perform or contract the debris removal work?

Yes No

Recoverable debris in Florida waters, Stafford Act declaration, no pollution threat

- FWC may assist eligible applicant with identifying and contacting owner
- If owner is found, apply insurance and owner takes vessel
- If no owner is found or if the owner is found but there is no insurance on the property and the owner surrenders rights, FEMA may reimburse applicant for removal
- Program in development: FWC Derelict Vessel Rapid Deployment Team to work with IC to map/inventory ADVs, assist in removal oversight, investigate vessel ownership and conduct before/after site surveys

EWP Eligibility Determination by NRCS

- Result of Presidential or NRCS State Conservationist declared disaster
- Waterway debris is not in coastal or tidally-influenced waters
- Waterway debris is result of natural disaster
- Recovery measures are for runoff retardation or erosion prevention
- Waterway debris is a threat to life and/or property
- Event caused a sudden impairment in the watershed
- Imminent threat was created by this event
- Have economic, environmental and social documentation adequate to warrant removal action
- Proposed removal action is technically viable and environmentally defensible

Flowchart Key

- Response to waterway debris that is exposed to or has the potential to release oil, hazardous substances, pollutants or contaminants
- Response to waterway debris that is not exposed to and does not have the potential to release oil, hazardous substances, pollutants or contaminants
- Indicates response may occur under Stafford Act authorities and/or funds

Waterway Debris/Incident Waterway Debris: Any solid material, including but not limited to vegetative debris and debris exposed to or that has the potential to release oil, hazardous substances, pollutants or contaminants, that enters a waterway following an acute incident and poses a threat to the natural or man-made environment. This may include shoreline and wetland debris and debris in some inland, non-tidal waterways.

ADV in Florida waters, no Stafford Act declaration

- FWC and/or county oversees identification/return of lost boats and legal processing, salvaging and disposal of ADVs
- If emergency debris clearance, ADVs moved
- If debris removal phase, try to identify owner and allow owner to remove. If not, follow abandoned property procedure and owner liable for removal costs.
- USCG may remove pollution threat (battery, oil)
- Program in development: FWC Derelict Vessel Rapid Deployment Team to work with IC (see "Recoverable debris" box below)

Debris in Florida waters, no Stafford Act declaration, no pollution threat

- Report to State Watch Office 1-800- 320-0519
- Response managed at lowest jurisdictional level capable of handling the removal: Local → State
- County-retained vessel registration fees may be used
- FWC may lead investigation to identify RP for debris
- DEP FCMP/FWC's Marine Debris Emergency Response Program may coordinate emergency removal of marine debris of unknown origins that poses a threat to health, human safety or natural resources. Program currently only operating in Southeast FL.
- Manages two programs for removal of lost and abandoned traps in state waters
- Note: Most submerged lands beneath navigable waters are property of the state. Title to these lands is held by the Board of Trustees with delegated authority to DEP to maintain and protect these lands for public use.

- Acronyms**
- ACP – Area Contingency Plan
 - ADV – Abandoned and Derelict Vessel
 - DEP – FL Department of Environmental Protection
 - EPA – U.S. Environmental Protection Agency
 - ESF – Emergency Support Function
 - EWP – Emergency Watershed Protection Program
 - FCMP – DEP's FL Coastal Management Program
 - FDEM – FL Division of Emergency Management
 - FEMA – Federal Emergency Management Agency
 - FWC – FL Fish and Wildlife Conservation Commission

- IC – Incident Commander
- NCP – National Oil & Hazardous Substance Contingency Plan
- NPS – National Park Service
- NRC – National Response Center
- NRCS – Natural Resources Conservation Service
- OER – DEP's Office of Emergency Response
- RP – Responsible Party (Owner, Operator, Lessee)
- USACE – U.S. Army Corps of Engineers
- USCG – U.S. Coast Guard
- USFWS – U.S. Fish and Wildlife Service

4. Roles and Responsibilities

Florida uses an “all events are locally managed” approach to emergency management (FDEM, 2012). Therefore, response to an acute waterway debris incident is generally managed at the lowest jurisdictional level capable of handling the response and removal (FDEM, 2020b). When local resources are overwhelmed, the county emergency management agency may request assistance from the State Emergency Response Team (SERT). The Federal Government may supplement state and local response efforts when their resources have been exceeded or when unique capabilities are needed. Local, state, and federal agency roles and responsibilities as they relate to waterway debris response are outlined in the following sections followed by responsibilities of tribal governments, private landowners, and volunteer and non-governmental organizations.

For a visual one-page representation of the most likely response structure, see “Florida Waterway Debris Response Flowchart” in [Section 3](#). For maps defining agency jurisdictional authorities, see [Section 4.7](#). A list of key agency authorities applicable to waterway debris response is presented in [Appendix 8.4](#). Additionally, organization contact information and corresponding response capabilities can be found in [Appendix 8.1](#) and [Appendix 8.2](#), respectively.

4.1 Local Governments

- Act as first responders to waterway debris incidents impacting coastal counties and their municipalities
- Oversee the identification and return of lost boats, manage the legal processing, salvaging and disposal of abandoned and derelict vessels (ADVs), and track at-risk vessels
- Develop and maintain debris management plans although there is no statutory requirement to do so. [Appendix 8.3](#) includes a list of coastal counties that have provided waterway debris information or address waterway debris in their debris management plans as reported via phone survey to FDEM. The lead agency for debris management planning is typically a local emergency management agency or public works department.
- May activate the Statewide Mutual Aid Agreement for the exchange of emergency mutual aid assistance with neighboring counties and among municipalities
- Counties in Florida
 - maintain an emergency management program which involves all local government agencies, private, non-governmental, and volunteer organizations
 - develop and maintain a Comprehensive Emergency Management Plan consistent with the state Comprehensive Emergency Management Plan (CEMP) that is submitted to Florida Division of Emergency Management (FDEM) for review and approval every four years
 - develop and maintain a county-level local mitigation strategy that is revised every five years and approved by the Federal Emergency Management Agency (FEMA). Although not required by statute, a local mitigation strategy is required to be eligible for FEMA post-disaster Hazard Mitigation Grant funds.
 - coordinate public information activities during an emergency or disaster and operate a 24-hour warning point with the capability of warning the public of an imminent or actual threat
 - may declare a local state of emergency and request assistance from the state when the event is beyond the capacity of local government

- retain vessel registration fees which may be used to remove derelict vessels, debris that specifically impedes boat access, and vessels and floating structures deemed a hazard to public safety and health for failure to comply with Fla. Stat. § 327.53 Marine Sanitation (Fla. Stat. § 328.72(15))
- Following a Stafford Act declaration, may serve as eligible applicant and receive public assistance reimbursement funding from FEMA to perform or contract waterway debris removal
 - Local emergency management agency offices serve as the beginning point for contact with FDEM
 - As applicant, responsible for determining ownership of recoverable waterway debris, providing a staging area for temporary storage of recoverable waterway debris, and demonstrating the pre-disaster condition and capacity of waterways
 - Coordinate waterway debris removal prioritization
- May serve as project sponsor and/or receive debris removal funding from the [Natural Resources Conservation Service \(NRCS\)](#) Emergency Watershed Protection Program (EWP) if specific criteria are met. See “Florida Waterway Debris Response Flowchart” in [Section 3](#) for EWP eligibility criteria.
- Local governments with delegated authority process permits and state-owned submerged lands authorizations according to operating agreements with Florida Department of Environmental Protection (DEP; DEP, 2020j)
- For additional information on permitting and compliance requirements, see [Section 5](#)

4.2 State Agencies

Florida Department of Agriculture and Consumer Services (FDACS)

Division of Animal Industry

- Serves as primary agency under state Emergency Support Function (ESF) 17 Animal and Agricultural Issues (FDEM, 2020b)
- Initiated development of Florida State Agricultural Response Team (FLSART) to support an effective and coordinated incident response for the animal and agricultural sectors in Florida (Florida State Agricultural Response Team, n.d.)
- Plans and coordinates actions to dispose of animal carcasses following a disaster (FDEM, 2015b)

Division of Aquaculture

- Regulates aquaculture facilities and manages leases of submerged state lands for aquaculture (Florida Department of Agriculture and Consumer Services [FDACS], 2019)
 - Require operators to develop and maintain a solid waste management plan that identifies all wastes generated (FDACS, 2016)
 - Requires Lessee’s identification information to be attached to all structures used for culturing shellfish in off-bottom or floating structures. If culturing structures become dislodged from the lease site, it is the Lessee’s responsibility to retrieve structures from the shoreline, seagrass beds, or submerged bottom anywhere within the aquatic preserve with minimal damage to affected resources. The structures shall be removed and properly disposed of or returned to the lease site.

Florida Forest Service

- Issues burn authorizations for open pile burning of disaster-generated vegetative debris (DEP, 2018b)

Florida Department of Environmental Protection (DEP)

- Most submerged lands waterward of the ordinary or mean high water line beneath navigable fresh water or tidally-influenced waters are property of the state. Title to these lands is held by the Board of Trustees with delegated authority to DEP to maintain these submerged lands for a reasonable degree of public use and access, and to protect the lands for future public use (DEP, n.d.-a; Fla. Admin. Code R. 18-21.0051)
- Primary agency under state ESF 10 Hazardous Materials and Environmental Protection and support agency under state ESF 3 Public Works and Engineering (FDEM, 2020b)
- Coordinates debris removal from state lands and parks (FDEM, 2020b)
- Following a Stafford Act declaration, may serve as eligible applicant and receive public assistance reimbursement funding from FEMA to perform or contract waterway debris removal
 - As applicant, responsible for determining ownership of recoverable waterway debris, providing a staging area for temporary storage of recoverable waterway debris, and demonstrating the pre-disaster condition and capacity of waterways

Division of Recreation and Parks

- Coordinates debris removal from state parks

Division of State Lands

- Coordinates debris removal from state lands including sovereignty submerged lands waterward of the ordinary or mean high water line, beneath navigable fresh water or beneath tidally-influenced waters to the state seaward boundary of 9 nautical miles in the Gulf of Mexico and 3 nautical miles in the Atlantic Ocean (DEP, 2020d; FDEM, 2020b)

Bureau of Public Land Administration

- Provides oversight for the management of activities on state-owned lands including lakes, rivers, and islands and manages approvals for activities on these lands (DEP, 2020b)

Submerged Lands Section

- Determines state ownership of lakes, streams, and submerged coastal areas (DEP, 2019d)

Division of Waste Management

Solid Waste Section

- Assists counties with identifying debris storage areas and coordinating final disposal
- Pre-approves disaster debris management sites (also known as debris staging areas or debris storage sites) annually for temporary storage and processing of disaster debris (FDEM, 2015b)
- After a disaster, authorizes use of pre-approved temporary debris storage sites and conducts final compliance inspection upon closure in order for the owner/operator of the site to receive FEMA public assistance funds (DEP, 2018b; FDEM, 2015b)

Division of Water Resource Management

Submerged Lands and Environmental Resources Coordination (SLERC)

- Responsible for environmental permitting of activities and water quality protection on sovereignty and other lands (DEP, 2020j; Fla. Admin. Code R. 18-21.002(1))
- Coordinates with lead federal agency to determine whether proposed debris removal activities are fully consistent with the Florida Coastal Management Program (DEP, 2020f)
- For additional information on DEP permitting and compliance requirements, see [Section 5](#)

Office of Emergency Response (OER)

- Lead state agency during response to waterway debris that is contaminated with oil or hazardous substance as primary agency under state ESF 10 Hazardous Materials and Environmental Protection (FDEM, 2020b)
 - Serves as State On-Scene Coordinator (SOSC) following release of hazardous material or oil to state waters
 - Provides point of coordination between state and federal response resources
- Provides 24-hour statewide support to local governments in response to actual or potential releases of oil and hazardous material (DEP, 2020e)
- Maintains list of 24-hour emergency response contractors with oil or hazardous material expertise

Office of Resilience and Coastal Protection

- Manages select state lands including 41 aquatic preserves and, in coordination with NOAA, three National Estuarine Research Reserves (NERR) and the Florida Keys National Marine Sanctuary (DEP, 2020g)

Coral Reef Conservation Program

- Administers the Southeast Florida Marine Debris Reporting and Removal Program as a partnership between DEP, Florida Fish and Wildlife Conservation Commission (FWC), and Palm Beach County Reef Rescue (DEP, 2020i)
 - Engages local stakeholders in reporting, removing and preventing marine debris in southeast Florida
 - Maintains a toll-free telephone hotline, an internet-based data entry form at www.SEAFFAN.net to report marine debris and a database to store information on reported marine debris and its distribution on southeast Florida reefs (DEP, 2020h)

Florida Coastal Management Program (FCMP)

- Conceptualized the Marine Debris Emergency Response Program in partnership with FWC to respond to extraordinary marine debris (shape, mass, volume, location or composition) of unknown origins that poses an imminent threat to human health and safety and/or natural resources and exceeds the response capabilities of local agencies (DEP & FWC, n.d.)
 - Currently only operational in southeast Florida and working to secure stable funding source
 - Proposed establishment of rapid response teams located regionally

Florida Department of Management Services

Division of State Purchasing

- Manages the Florida Emergency Supplier Network as a master list of suppliers willing to be a resource for products and services during emergencies (Florida Department of Management Services, 2020)

Florida Department of State

Division of Historical Resources

Bureau of Historic Preservation

- Serves as the State Historic Preservation Office (SHPO) and ensures compliance with the National Historic Preservation Act
- Compliance and Review Section reviews proposed debris removal activities to evaluate potential impacts to historic or cultural sites

- For additional information on Bureau of Historic Preservation compliance requirements, see [Section 5](#)

Florida Department of Transportation

- Serves as primary agency under state ESF 3 Public Works and Engineering
- Works with support agencies under state ESF 3 to coordinate emergency work to clear debris from transportation routes including marine infrastructure such as seaports and fresh and salt water routes (FDEM, 2020b)

Florida Division of Emergency Management (FDEM)

- Coordinates statewide emergency management program as lead state agency for emergency preparedness, mitigation, response, and recovery (FDEM, 2020b)
- Prepares and implements the state CEMP and assists political subdivisions in preparing and maintaining local comprehensive emergency management plans and local mitigation strategies
- Following a Stafford Act declaration, serves as coordination point between FEMA and state and local eligible applicants
 - Serves as FEMA grantee and administers public assistance funding to eligible applicants
 - Coordinates damage assessment and needs assessment process with local and federal assessment teams
 - Coordinates with regulatory agencies to expedite acquisition of environmental compliance documents needed by applicants
 - Deploys to field offices to lend technical assistance and meet with regulatory agencies, contractors, and/or applicants to correct debris problems that may affect funding
- Provides debris management technical assistance to local governments including pre-event planning, debris operations assistance, and aiding in closure of public assistance grants
 - Reviews debris management plans, debris removal contracts, and private property ordinances prior to or after an event
 - Provides guidelines for debris operations under programs such as FEMA's public assistance program
 - Assists with issues such as environmental compliance, documentation, regulations, and special debris types including waterway debris
 - Conducts debris operations training
- Maintains the State Watch Office as a statewide system of 24-hour communications and warning to report any incident associated with weather phenomena involving possible or actual damage to property or persons, incidents requiring state or federal assistance, and all incidents involving commercial vessels (DEP, 2019c; FDEM, 2015a)
 - Acute waterway debris incidents should be reported to the State Watch Office to begin a coordinated, proper response. Once notified, the State Watch Office will contact on-duty local emergency response and emergency management personnel.
- Activates the SERT composed of staff from state agencies, volunteer, and non-governmental organizations grouped into 18 ESFs that carry out response and recovery activities during a disaster (FDEM, 2020b)
 - Multi-agency Debris Management Coordination Group may be formed to coordinate statewide debris operations and is led by FDEM State Debris & Special Considerations Officer

- State Deputy Debris Officer may be assigned to develop tactics for waterway, canal and drainage debris removal
- Develops intra- and interstate mutual aid agreements
- Maintains the *Enhanced State Hazard Mitigation Plan* (FDEM, 2018)
- Maintains the common operation picture/situational awareness application Geospatial Assessment Tool for Operations and Response (GATOR) for the display of geographic information to support emergency preparedness, operations and response (FDEM, n.d.)

Florida Fish and Wildlife Conservation Commission (FWC)

Division of Habitat and Species Conservation

- Coordinates the Marine Debris Emergency Response Program in partnership with DEP's FCMP to respond to extraordinary marine debris (shape, mass, volume, location or composition) of unknown origins that poses an imminent threat to human health and safety and/or natural resources and exceeds the response capabilities of local agencies (DEP & FWC, n.d.)
 - Currently only operational in southeast Florida and working to secure stable funding source
- Maintains the state of Florida threatened and endangered species list (FWC, 2020f)

Division of Law Enforcement

Boating and Waterways

- In coordination with local entities, oversees the investigative and legal process for lost and abandoned vessels located at or below the high water mark within Florida waters after a disaster. This includes the identification and returning of lost boats, and the legally processing, salvaging, and disposing of abandoned and derelict boats (DEP, 2019b).
 - Owners of derelict vessels may be charged with a crime under Florida law and are liable for removal costs, fines and fees for removal (FWC, 2020a)
- Maintains web-enabled database application for marine law enforcement officers and local governments to monitor and track at-risk, abandoned and derelict vessels (FWC, 2020e)
- May partner with U.S. Coast Guard (USCG) to remove vessels after USCG has abated the pollution threat
- May oversee post-hurricane marine debris response, removal, research, monitoring, and mitigation as well as marine debris project and program coordination
- May enter into mutual aid agreements with counties to respond to waterway debris incidents
- Provides first responder capabilities using specialized equipment to access remote locations
- Maintains aviation assets capable of providing immediate impact assessments, aerial observation and monitoring of events, and delivering critical supplies and response personnel to disaster sites
- Oversees and coordinates statewide regulatory waterway markers, marks hazards to navigation, and notifies USCG for issuance of notice to mariners (FWC, 2020d)
- Enforces boating rules and regulations, manages public waters and access to them, and conducts boating accident investigations (FWC, 2020c)
- Statewide coordinator for Waterborne Response Team (WRT) comprised of law enforcement officers with specialized training in hazardous incidents (FDEM, 2012)
- Developing a Derelict Vessel Rapid Deployment Team with specialized training to work with Incident Commander (IC) after storm events to map and inventory derelict vessels, assist in removal oversight, investigate vessel ownership and conduct before and after site surveys

Division of Marine Fisheries Management

- Manages the Spiny Lobster, Stone Crab and Blue Crab Trap Retrieval Program to contract commercial fishermen to remove fishable traps from state waters during closed seasons
- Manages the Derelict Trap and Trap Debris Removal Program which authorizes volunteer groups to collect derelict traps and trap debris during open or closed seasons (FWC, 2020b)

Fish and Wildlife Research Institute (FWRI)

- Serves as state scientific support coordinator (SSC) to provide technical support and coordinate application of FWC assets and services during emergencies to help DEP's SOSC make timely operational decisions
- Designated as primary contact for fish and wildlife issues in the event of large oil or toxic substance spill within the state of Florida (FWC, 2012)
 - Provides geographic information systems support to DEP and the Environmental Unit during oil spills

Florida Inland Navigation District (FIND)

- Special state taxing district responsible for management and maintenance of the Atlantic Intracoastal Waterway (Florida Inland Navigation District [FIND], 2016)
- Serves as state sponsor of the Atlantic Intracoastal Waterway and develops long-range plans for maintenance (Fla. Stat. § 374.975(3))
- Consists of 12 counties along the east coast of Florida from Nassau through Miami-Dade County (FIND, 2016)

Florida Ports

- 15 public seaports (Florida Ports Council, 2020)
- May request assistance from NOAA's Navigation Response Team (NRT) to survey ports and near-shore waterways to identify dangerous objects or changes in water depth following a disaster

Water Management Districts (WMD)

- Florida's five WMDs may pursue funding and approval from FEMA for debris on land and water within their jurisdictions (DEP, 2019b)
- Delegated responsibility to process permits and state-owned submerged lands authorizations according to operating agreements with DEP (DEP, 2019a)
- For additional information on permitting and compliance requirements, see [Section 5](#)

West Coast Inland Navigation District (WCIND)

- Multi-county special taxing body responsible for management and maintenance of the Gulf Intracoastal Waterway from Anclote Key to the Caloosahatchee River
- Serves as state sponsor of the Gulf Intracoastal Waterway and develops long-range plans for maintenance (Fla. Stat. § 374.975(3))
- Consists of Manatee, Sarasota, Charlotte and Lee counties (West Coast Inland Navigation District [WCIND], 2019)
- Supports county and local governments in maintaining and enhancing public navigation channels and inlets, boating access facilities, waterfront parks, piers and special structures (WCIND, 2019)

4.3 Federal Agencies

Animal and Plant Health Inspection Service (APHIS)

- Veterinary services program provides for removal and burial of diseased animal carcasses
- Manages plant protection and quarantine program to reduce the risk of introduction and spread of invasive species through planning, surveillance, quick detection, and containment

Bureau of Safety and Environmental Enforcement (BSEE)

- Manages a Marine Trash and Debris Program to eliminate debris associated with oil and gas operations on the Outer Continental Shelf (OCS)
- Regulates marine trash and debris for oil and gas operations and renewable energy development on the OCS
- Enforce requirement that items be clearly marked to identify the owner and items lost overboard be recorded, reported, and retrieved if possible
- Requires annual training of offshore oil and gas workers to reduce marine debris

Federal Emergency Management Agency (FEMA), Region IV

- Under the Stafford Act, provides reimbursement funding for eligible debris removal from navigable waterways (non-federally maintained) or natural waterways during Presidential major disaster declarations when another federal agency does not have authority to fund the activity (FEMA, 2018)
 - Provides funding to eligible applicants at a typical cost share of 75% FEMA, 12.5% state, and 12.5% eligible applicant
 - Issues mission assignments to other federal agencies for technical assistance, federal operations support, or to perform or contract debris removal when local and state capabilities are exceeded
- Makes eligibility determinations for debris removal on a case-by-case discretionary basis in coordination with the eligible applicant, state, and other federal agencies
 - Debris removal must be necessary to eliminate the immediate threat to life, public health and safety, or improved property (FEMA, 2018)
 - For navigable waterways, debris removal is limited to a max depth of 2 feet below the low tide draft of the largest vessel that utilized the waterway prior to the incident. Any debris below this zone is not eligible unless it is necessary in order to remove debris extending upward into an eligible zone (FEMA, 2018)
 - For non-navigable waterways, including natural waterways, debris removal is only eligible to the extent that it is necessary to eliminate an immediate threat including the following: if the debris obstructs, or could obstruct, intake structures; if the debris could cause damage to structures; or if the debris is causing, or could cause, flooding to property during the occurrence of a 5-year flood (a flood that has a 20 percent chance of occurring in any given year; FEMA, 2018)
- Employs debris specialists that can be mobilized to assist eligible applicants with debris management
- May reimburse costs for use of side scan sonar that identifies eligible submerged debris and sunken vessels

National Aeronautics and Space Administration (NASA)

- Coordinates with public and/or private entities in the flight vicinity to manage risk associated with planned and unplanned debris and/or potentially hazardous material that

remains after impact, such as potential hazards to navigation due to floating debris (NASA, 2018)

- For response to launch debris in a waterway or shoreline, see the [U.S. Air Force](#) section below

National Oceanic and Atmospheric Administration (NOAA)

National Marine Fisheries Service (NMFS or NOAA Fisheries)

Office of Habitat Conservation and Office of Protected Resources

- Reviews proposed debris removal activities that involve a federal agency (directly or through funding and/or issuance of a federal permit) for compliance with Magnuson-Stevens Fisheries Conservation and Management Act and Endangered Species Act (ESA)
- For additional information on NOAA Fisheries compliance requirements, see [Section 5](#)

National Ocean Service

Office of Coast Survey

- Mobilizes NRT to survey ports and near-shore waterways for sunken debris, changes in water depth, and hazards to navigation following a disaster

Office of National Geodetic Survey

- Acquires and rapidly disseminates spatially-referenced remote-sensing datasets to support national emergency response. Imagery is obtained using high resolution digital cameras, film-based aerial camera systems, Light Detection and Ranging (LIDAR), and thermal and hyperspectral imagers.

Office of National Marine Sanctuaries, Florida Keys National Marine Sanctuary (FKNMS)

- Legislation prohibits discharging or depositing materials or other matter into FKNMS, altering the sea floor, or abandoning any structure or material on the sea floor
- Assists with identifying, locating, physically removing, and coordinating removal of debris in FKNMS with other agencies and private partners. May manage contracts for removal projects
- Conducts and/or coordinates multiple shoreline and coral reef cleanup projects annually
- Partners with other agencies in the Florida Keys with enforcement authority such as FWC, NOAA Office of Law Enforcement, USCG, and U.S. Fish and Wildlife Service (USFWS)
- Maintains boundary/regulatory buoys and mooring buoys within FKNMS
- Issues permits for conducting research within FKNMS and consults with other agencies who conduct or have regulatory authority over activities that may occur within FKNMS
- For a map of FKNMS boundaries, see [Section 4.7](#)

Office of Response and Restoration

- Manages the Environmental Response Management Application (ERMA), a web-based geographic information system (GIS) that includes an [online](#) dynamic version of the “Florida Waterway Debris Response Map” (NOAA, 2021)
- Serves as scientific support coordinators to coordinate application of NOAA assets and services during emergencies to help the federal on-scene coordinator (FOSC) make timely operational decisions
- Provides scientific support for debris response planning and operations, including baseline information, debris behavior, debris impact, debris survey and detection protocols, removal best management practices (BMPs), disposal guidance, and information management

- May provide onsite support to internal and external partners at an incident command post or joint field office if there is a need for marine debris or NOAA expertise
- Funds marine debris assessment and removal projects through grants or congressional supplemental funding
- Facilitates inter-agency planning and coordination for responses to marine debris events
- Develops external communications such as talking points appropriate for the public, informational graphics, etc. to ensure the public and partner agencies understand and act on sound science and information critical to response and recovery operations
- For events determined by the NOAA Administrator to be severe marine debris events, may develop interagency plans, assess composition volume and trajectory of associated marine debris, and estimate potential impacts to the economy, human health, and navigation safety

National Weather Service

- Predicts, forecasts, and issues official watches and warnings of severe weather, including hurricanes
- Provides operational tools and briefings to federal, state, and local officials for emergency management awareness and preparedness and to provide decision support services

National Park Service (NPS)

- Conducts waterway debris assessment and cleanup within their jurisdiction in coordination with county, state, and other federal partners
- Organizes volunteer beach cleanups on NPS lands when possible
- For a map of national parks in Florida, see [Section 4.7](#)

Natural Resources Conservation Service (NRCS)

- When funding is available, provides emergency financial and technical assistance through the Emergency Watershed Protection (EWP) program for the following: to protect from additional flooding or soil erosion; to reduce threats to life or property from a watershed impairment, including sediment and debris removal in floodplains and uplands; and to restore the hydraulic capacity to the natural environment to the maximum extent practical. Projects must be economically and environmentally defensible and technically sound.
 - Help communities address watershed impairments that pose imminent threats to lives and property as a result of natural disasters
 - Typical cost share of 75% NRCS and 25% project sponsor
 - Public and private landowners are eligible for assistance but must be represented by a project sponsor, including state government, legal subdivisions of the state, such as a city, county, water management district, drainage district, or any Native American tribe or tribal organization
- Assists in the location of burial pits for animal mortality
- See “Florida Waterway Debris Response Flowchart” in [Section 3](#) for EWP eligibility criteria

U.S. Air Force

- Coordinates and manages waterway debris assessment and cleanup on Air Force bases
- Manages a range safety program at Patrick Air Force Base to protect the public and property during range operations such as landing, flying, and testing launch/flight vehicles. The program evaluates, mitigates, and controls debris associated with range operations.
- Launch operators are required to establish procedural controls for hazards associated with an unsuccessful flight. These procedures must include plans for recovery and salvage of launch vehicle debris and safe disposal of hazardous materials (14 C.F.R. § 417.415).

- For bodies that remain buoyant after impact and present a hazard to maritime vessels or platforms, a means of sinking or recovering the body is required. It is the launch operator/range user's responsibility to recover/sink any debris (U.S. Air Force Space Command, 2017).
- If launch/range debris has been found in a waterway or shoreline, notify the Patrick Command Post who may refer callers to the responsible launch operator/range user
- For a map of Department of Defense-owned lands in Florida, including Air Force Bases, see [Section 4.7](#)

U.S. Army Corps of Engineers (USACE), Mobile District and Jacksonville District

- Maintains pre-event contracts regionally for all U.S. states and most territories
- May request assistance from NOAA's NRT to survey ports and near-shore waterways

Emergency Operations

- Serves as lead federal agency under ESF 3 Public Works and Engineering. Jacksonville District serves as lead in the state but may subtask Mobile District for debris. Mobile District is the debris lead for USACE South Atlantic Division.
- Following a Stafford Act declaration, may lead eligible debris removal from navigable waterways (non-federally maintained) and wetlands under a FEMA mission assignment to perform or contract debris removal and surveying

Navigation

- Responsible for operation, maintenance, and debris removal from federally maintained waterways and channels within their districts
- For a map of USACE federally maintained waterways and channels and the civil works boundary between Mobile and Jacksonville Districts, see [Section 4.7](#)

Regulatory Program

- Jacksonville District issues permits for debris removal within waterways and wetlands throughout the state
- For information on USACE permitting and compliance requirements, see [Section 5](#)

U.S. Coast Guard (USCG), District 7 (Sectors St. Petersburg, Key West, Miami and Jacksonville) and District 8 (Sector Mobile)

- In most cases, removal of incident waterway debris by USCG is not authorized
- Responds to oil and hazardous material releases or threats of release in waterways within the coastal zone as defined in the USCG Sector Area Contingency Plans (ACP)
 - Removal actions generally limited to removing oil and other hazardous substances while leaving vessels in place. May coordinate with FWC or local agencies to have vessel removed after abating pollution threat.
 - Responds to pollution threats in federally maintained waterways in coordination with USACE
- Serves as lead federal agency (FOSC) under ESF 10 Oil and Hazardous Materials Response in the ACP coastal zone
 - Directs response in accordance with the National Contingency Plan (NCP)
 - Coordinates with state, tribal, and territorial governments and oversees response by a responsible party (RP)

- Unlike response under a Stafford Act declaration, USCG may respond without a request from local, state, or tribal governments under the NCP. During Stafford Act declarations, USCG retains the authority to act under the NCP.
- Maintains a year-round, 24-hour telephone watch through the National Response Center (NRC) for reporting of oil and hazardous material releases
- Establishes a safety zone around hazards to navigation and broadcasts maritime safety warnings including the broadcast notice to mariners and the local notice to mariners to warn of wrecked vessels obstructing watercourse or creating hazards to navigation within primary navigable waterways (DEP, 2019b)
- Following a Stafford Act declaration, may lead removal of contaminated waterway debris under a FEMA mission assignment to perform or contract the work
- May request assistance from NOAA's NRT to survey ports and near-shore waterways
- For a map of the USCG sector boundaries and the ACP coastal-inland zone boundary, see [Section 4.7](#)

U.S. Environmental Protection Agency (EPA), Region IV

- Responds to oil and hazardous substance releases or threats of release in waterways within the inland zone as defined in the USCG Sector ACPs
 - For a map of the ACP coastal-inland zone boundary, see [Section 4.7](#)
- Serves as lead federal agency (FOSC) under ESF 10 Oil and Hazardous Materials Response in the ACP inland zone and in incidents affecting both inland and coastal zones
 - Directs response in accordance with the NCP
 - Coordinates with state, tribal, and territorial governments and oversees response by a responsible party
 - Unlike response under a Stafford Act declaration, EPA may respond without a request from local, state, or tribal governments under the NCP. During Stafford Act declarations, EPA retains the authority to act under the NCP.
- Following a Stafford Act declaration, may lead removal of contaminated waterway debris under a FEMA mission assignment to perform or contract the work

U.S. Fish and Wildlife Service (USFWS)

Ecological Services Program

- Reviews proposed debris removal activities that involve a federal agency (directly or through funding and/or issuance of a federal permit) for compliance with Endangered Species Act (ESA) and Coastal Barrier Resources Act (CBRA)
- For additional information on USFWS compliance requirements, see [Section 5](#)

National Wildlife Refuges

- Coordinates and manages waterway debris assessment and cleanup in National Wildlife Refuges (NWR)
- Provides BMPs to protect listed threatened or endangered land and freshwater species, certain marine species, and their critical habitat
- For a map of NWRs in Florida, see [Section 4.7](#)

U.S. Navy

- Coordinates and manages waterway debris assessment and cleanup on Naval Air Stations
- For a map of Department of Defense-owned lands in Florida, including Naval Air Stations, see [Section 4.7](#)

Supervisor of Salvage and Diving (SUPSALV)

- Manage and provide technical assistance for salvage, deep search and recovery, towing, and oil spill response operations
- Accesses and coordinates the U.S. Navy’s hydrographic survey assets and capabilities
- Maintains an array of remotely operated vehicles (ROVs), oil spill response, and salvage equipment
- Exercises and manages regional standing emergency salvage contracts to quickly draw upon the required resources of the commercial salvage industry (U.S. National Response Team, 2020)

4.4 Tribal Governments

Miccosukee Tribe of Indians

- As landowners, coordinate and manage waterway debris assessment and cleanup in the area of their jurisdiction
- Following a Stafford Act declaration, may serve as eligible applicant and receive public assistance reimbursement funding from FEMA to perform or contract waterway debris removal
- Coordinates with EPA and USCG for removal of waterway debris contaminated with or with the potential to release oil and hazardous substances

Seminole Tribe of Florida

- As landowners, coordinate and manage waterway debris assessment and cleanup in the area of their jurisdiction
- Following a Stafford Act declaration, may serve as eligible applicant and receive public assistance reimbursement funding from FEMA to perform or contract waterway debris removal
- Coordinates with EPA and USCG for removal of waterway debris contaminated with or with the potential to release oil and hazardous substances

4.5 Private Landowners

- After a Stafford Act declaration, debris removal from private property or privately-owned waterways and banks is generally the responsibility of the property owner and not eligible for FEMA funding unless its removal is necessary to mitigate a health and safety hazard and is in the public interest (FEMA, 2018)
- Private property owners are responsible for removing debris from their own property, whether upland or wetland (DEP, 2019b)
- May report acute waterway debris incidents to local emergency management agency or State Watch Office to begin a coordinated, proper response (FDEM, 2015a)
- May complete right-of-entry agreements with entities conducting private property debris removal or using private property as an access point

4.6 Volunteer and Non-Governmental Organizations

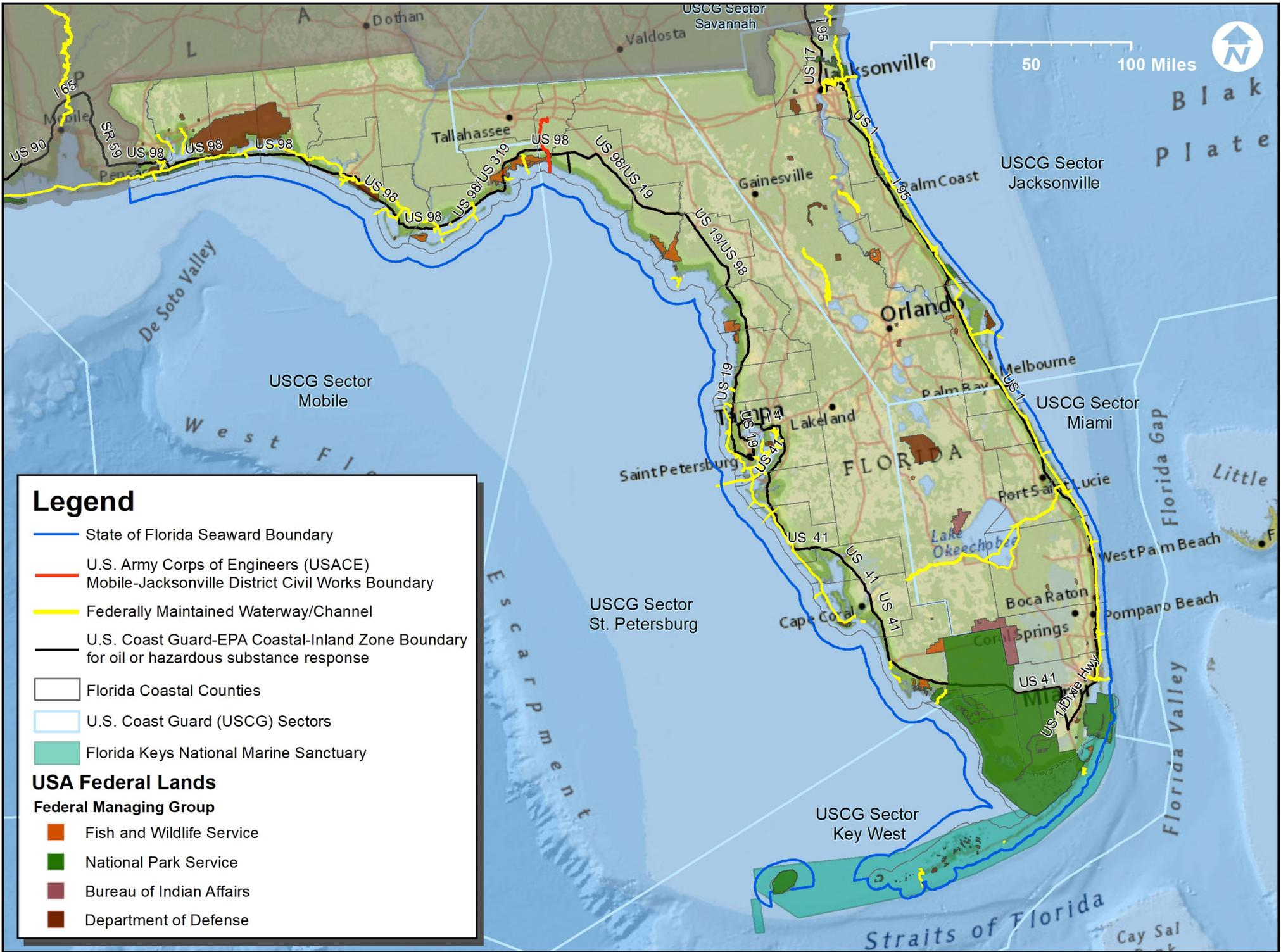
- May provide cleanup and debris removal services as part of state ESF 15 Volunteers and Donations (FDEM, 2020b)

- Trained volunteers may serve as monitors on behalf of FEMA applicants during debris operations, may obtain right-of-entry documentation to remove debris from private property, and may separate debris by type at curbside
- Skilled volunteers such as arborists, heavy machine operators, and chainsaw operators may be enlisted to assist with removal operations
- Responsibilities may be identified in county comprehensive emergency management plans

4.7 Florida Waterway Debris Response Maps

The “Florida Incident Waterway Debris Response Maps” display relevant agency jurisdiction boundaries. After an acute waterway debris incident, the agency (or agencies) with jurisdiction and authority for removing debris will vary depending on where the debris is located. These regional maps include information that stakeholders identified as important in determining jurisdiction within the state. A dynamic version of the response map is also available [online](#) in ERMA (NOAA, 2021). For detailed information regarding state and federal agency roles and responsibilities, see Sections [4.2](#) and [4.3](#), respectively. Select agency authorities applicable to waterway debris response are presented in [Appendix 8.4](#).

Florida Incident Waterway Debris Response Map



Legend

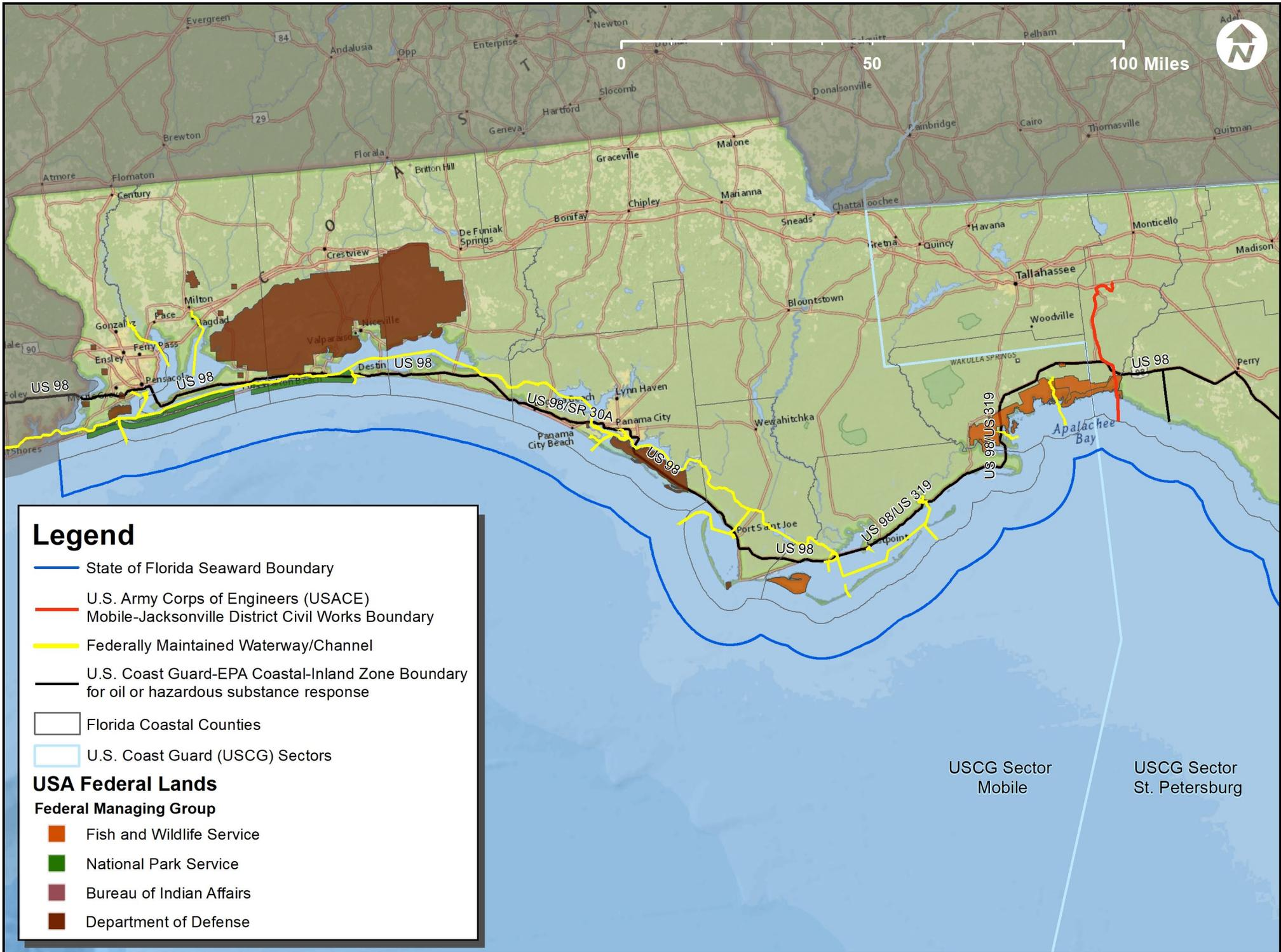
- State of Florida Seaward Boundary
- U.S. Army Corps of Engineers (USACE) Mobile-Jacksonville District Civil Works Boundary
- Federally Maintained Waterway/Channel
- U.S. Coast Guard-EPA Coastal-Inland Zone Boundary for oil or hazardous substance response
- Florida Coastal Counties
- U.S. Coast Guard (USCG) Sectors
- Florida Keys National Marine Sanctuary

USA Federal Lands

Federal Managing Group

- Fish and Wildlife Service
- National Park Service
- Bureau of Indian Affairs
- Department of Defense

Florida Incident Waterway Debris Response Map



Legend

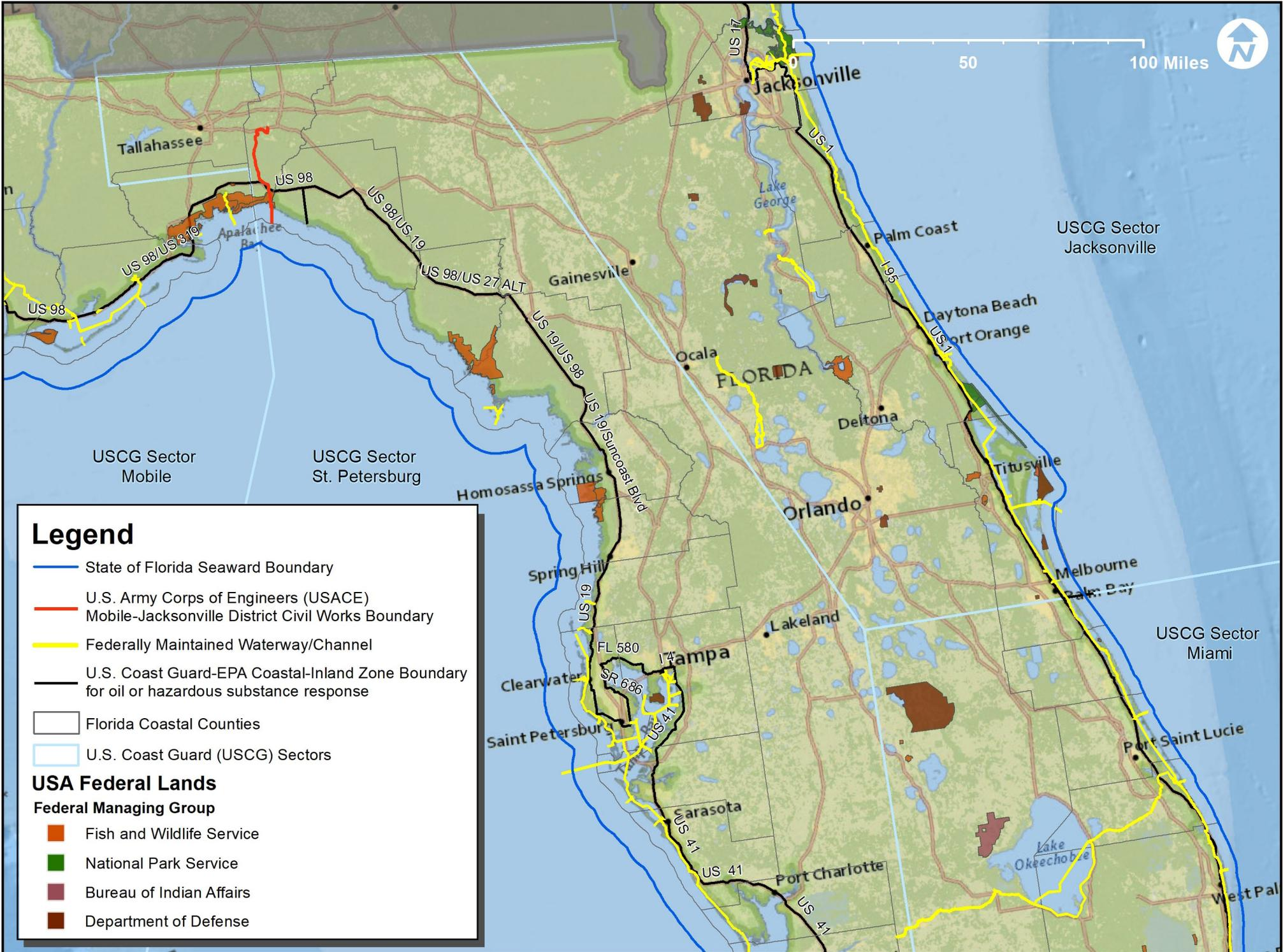
- State of Florida Seaward Boundary
- U.S. Army Corps of Engineers (USACE) Mobile-Jacksonville District Civil Works Boundary
- Federally Maintained Waterway/Channel
- U.S. Coast Guard-EPA Coastal-Inland Zone Boundary for oil or hazardous substance response
- Florida Coastal Counties
- U.S. Coast Guard (USCG) Sectors

USA Federal Lands

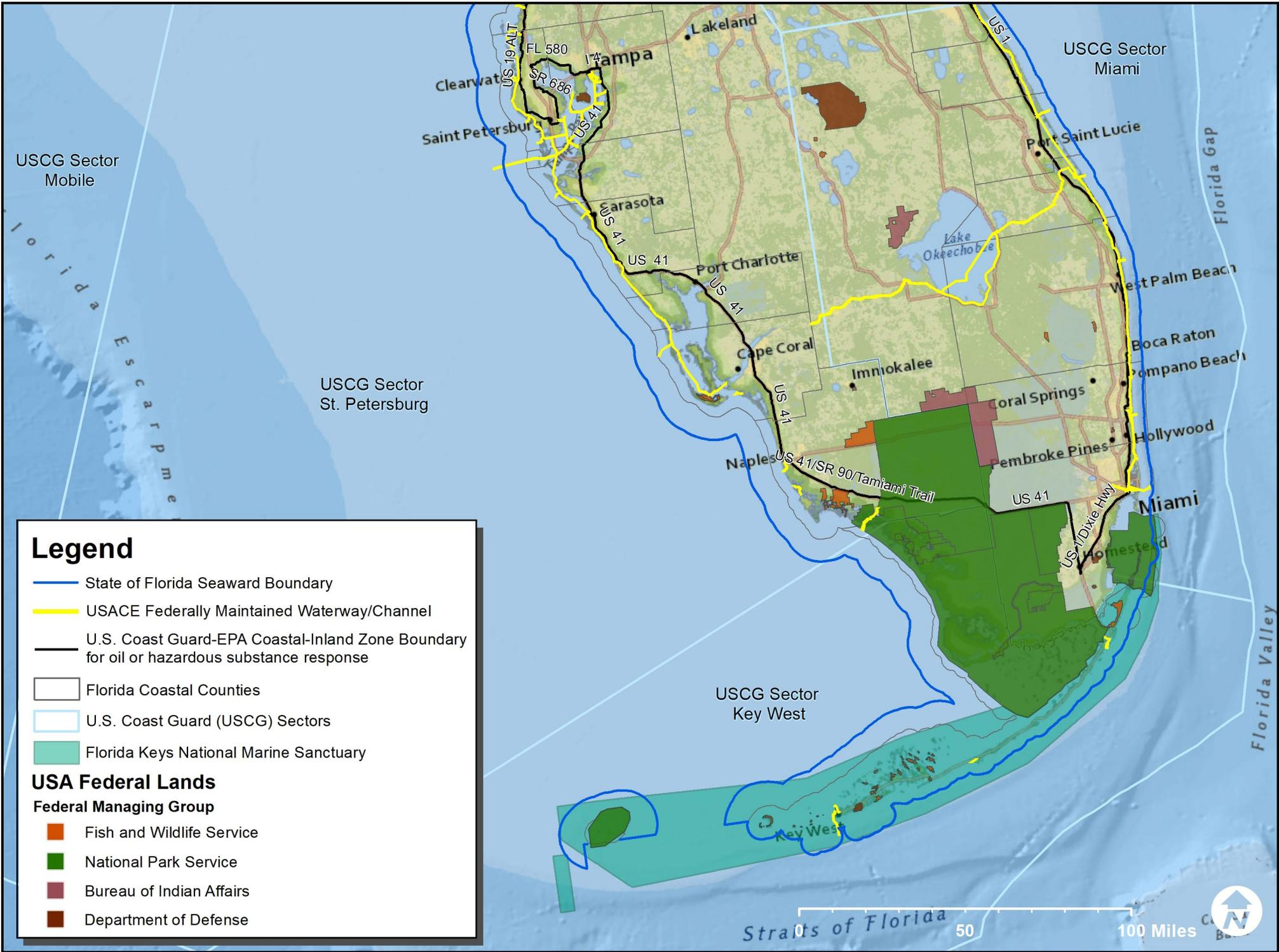
Federal Managing Group

- Fish and Wildlife Service
- National Park Service
- Bureau of Indian Affairs
- Department of Defense

Florida Incident Waterway Debris Response Map



Florida Incident Waterway Debris Response Map



Legend

- State of Florida Seaward Boundary
- USACE Federally Maintained Waterway/Channel
- U.S. Coast Guard-EPA Coastal-Inland Zone Boundary for oil or hazardous substance response
- Florida Coastal Counties
- U.S. Coast Guard (USCG) Sectors
- Florida Keys National Marine Sanctuary

USA Federal Lands

Federal Managing Group

- Fish and Wildlife Service
- National Park Service
- Bureau of Indian Affairs
- Department of Defense

Straits of Florida

50

100 Miles



5. Permitting and Compliance Requirements in Florida

Before waterway debris removal work can begin, organizations responsible for removal must meet certain permitting and compliance requirements. While the agency or individual conducting the debris removal work is responsible for obtaining necessary permits—such as a U.S. Army Corps of Engineers (USACE) permit—it is the responsibility of the lead federal agency to ensure compliance with the National Environmental Policy Act (NEPA) and to consult with tribal and resource agencies including Florida Department of State’s Bureau of Historic Preservation, U.S. Fish and Wildlife Service (USFWS), and National Oceanic and Atmospheric Administration (NOAA) Fisheries.

During response under a Stafford Act declaration, the Federal Emergency Management Agency (FEMA) provides funding to applicants for debris removal and is therefore considered the lead federal agency responsible for tribal and resource agency coordination. Florida Division of Emergency Management (FDEM) serves as a liaison between FEMA and local governments during declared events. FDEM also provides technical assistance to local governments to help navigate the permitting process. If waterway debris removal is conducted without FEMA funding and there are no federal agencies involved in removal activities, USACE is considered the lead federal agency as the permitting agency (if a permit is required).

A brief description of individual agency requirements and authorities is outlined below and is summarized in the “Permitting and Compliance for Waterway Debris Removal in Florida” handout in [Section 5.3](#). Organization contact information can be found in [Appendix 8.1](#), and select agency authorities are presented in [Appendix 8.4](#). For more detailed information, refer to FDEM’s publication *The Florida Greenbook: Environmental and Historic Preservation Compliance* (FDEM, 2015b).

5.1 State Requirements

Florida Department of Environmental Protection (DEP)

Division of Water Resource Management

Beaches, Inlets and Ports Program

- If debris removal work is on or likely to affect Florida’s natural sandy beaches, a Joint Coastal Permit may be required. Environmental Resource Program (ERP) permitting and state-owned submerged lands authorizations described below are included in the Joint Coastal Permit process, and application instructions are included on the Joint Coastal Permit web page (DEP, 2019e; DEP, 2020a).

Submerged Lands and Environmental Resources Coordination (SLERC)

- An ERP permit may be required for debris removal within waterways and wetlands if the activity involves the alteration of surface water flows. This includes clearing, grading, construction of structures, filling, and dredging (DEP, 2019a; DEP 2020j).
 - ERP permit is not required for removal of derelict vessels from state waters by federal, state, and local agencies as long as BMPs are followed and no harm to the environment is done (Fla. Admin. Code R. 62-330.051(5)(g))
- Debris removal projects that are along navigable waters and extend past the mean high water line may also require a state-owned submerged lands authorization to use lands that belong to the state of Florida (DEP, n.d.-a)
- ERP permits and state-owned submerged lands authorizations are processed through DEP district offices, WMDs, and delegated local governments. Operating agreements between

these entities spell out who will process a given application (DEP, 2019a; DEP, 2019e; DEP, 2020j).

- DEP has six district offices, located regionally throughout the state (Figure 3)
- Local governments with delegated ERP permit authority include Broward County, Miami-Dade County, and Hillsborough County (DEP, 2020j)
- USACE, DEP, and WMDs have a joint permit application process whereby DEP or WMD distribute an application to the appropriate USACE regulatory office if required
- DEP may issue a disaster-specific Emergency Final Order to waive or streamline various permitting requirements, which could include activities related to debris operations
- For permitting questions, see DEP’s Environmental Resource Permitting Help website (DEP, n.d.-b)

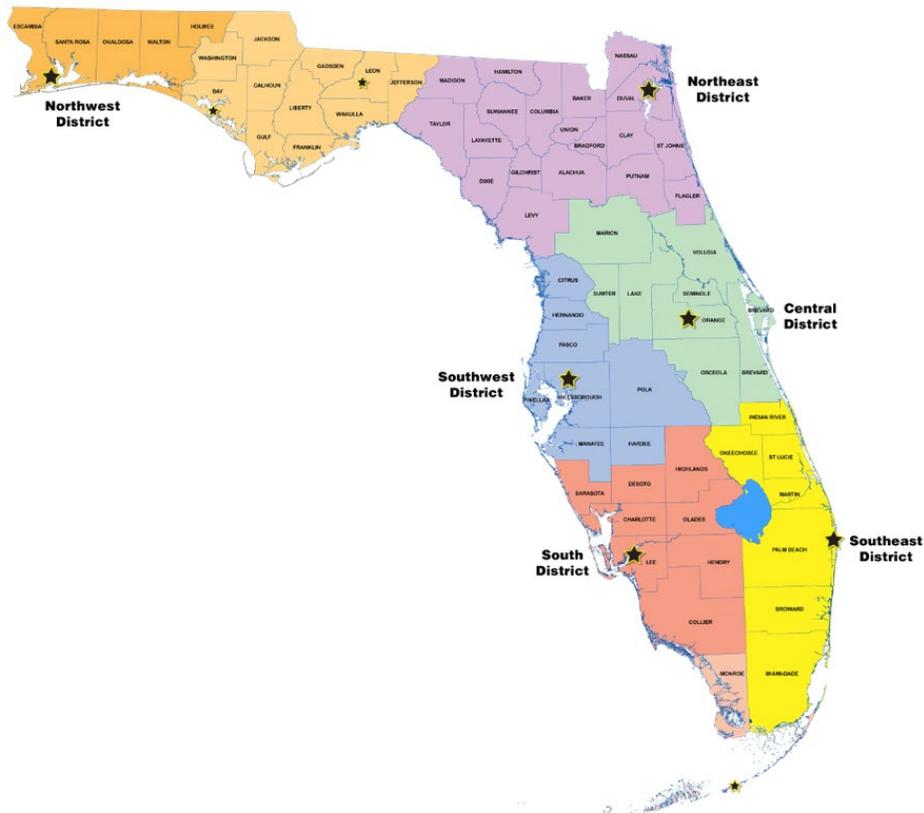


Figure 3. Florida Department of Environmental Protection district offices (Florida Department of Environmental Protection, 2020c).

Florida Department of State
Division of Historical Resources
Bureau of Historic Preservation

- The National Historic Preservation Act requires federal agencies to take into account an undertaking’s potential to affect any district, site, building, structure, or object included in or eligible for the National Register of Historic Places

- If a waterway debris removal project in Florida involves a federal agency (directly or through funding and/or issuance of a federal permit), it is the responsibility of the lead federal agency to determine whether activities have the potential to affect historic or cultural sites. If so, the lead federal agency must coordinate with the Bureau of Historic Preservation prior to beginning debris removal.

Water Management Districts (WMD)

- Process ERP permits and state-owned submerged lands authorizations according to operating agreements with DEP (DEP, 2019a)
- Florida is divided into five WMDs, which include: Northwest Florida WMD, Suwannee River WMD, St. Johns River WMD, South Florida WMD, and Southwest Florida WMD (Figure 4)
- See [DEP](#) section above for additional details

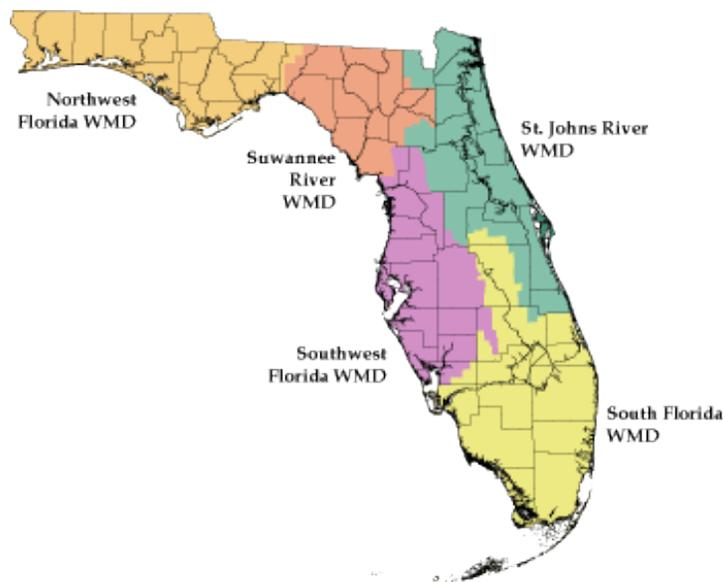


Figure 4. Florida Water Management Districts (Florida Department of Environmental Protection, 2019f).

5.2 Federal Requirements

National Environmental Policy Act (NEPA)

- NEPA requires federal agencies to follow a specific planning process to ensure environmental consequences of a federally funded action have been considered
- If a waterway debris removal project involves a federal agency (directly or through funding and/or issuance of a federal permit), it is the responsibility of the lead federal agency to ensure NEPA compliance
 - FEMA is provided with statutory exclusions under Section 316 of the Stafford Act which exempts debris removal from the NEPA review process
 - Therefore, the NEPA review process is not required when FEMA is providing funding for waterway debris removal under a Stafford Act declaration. However, compliance with all other federal, state, and local environmental laws and regulations is still required, even when a project is statutorily excluded from NEPA review.

- For waterway debris removal operations, the impact of removal must be evaluated to minimize environmental and ecological damage to the maximum practical extent. In some cases, debris removal may be more environmentally damaging than leaving the debris in place.

National Oceanic and Atmospheric Administration (NOAA)

National Marine Fisheries Service (NMFS or NOAA Fisheries)

- If a waterway debris removal project in Florida involves a federal agency (directly or through funding and/or issuance of a federal permit), it is the responsibility of the lead federal agency to coordinate with NOAA Fisheries Southeast Regional Office prior to beginning debris removal work to ensure compliance with the Endangered Species Act (ESA) and Magnuson-Stevens Fisheries Conservation and Management Act
 - ESA directs all federal agencies to ensure the actions they take, including those they fund or authorize, do not adversely affect listed threatened or endangered species or critical habitat. Generally, USFWS manages land and freshwater species, while NOAA Fisheries manages marine and anadromous species. If a federal agency determines their activities or actions will affect listed species or designated critical habitat—even if the effects are expected to be beneficial—they must consult with NOAA Fisheries or USFWS. See NOAA Fisheries Southeast Regional Office’s threatened and endangered species web page for an up-to-date Florida ESA-listed marine species list (NOAA, 2019b).
 - Magnuson-Stevens Fisheries Conservation and Management Act directs all federal agencies to ensure the actions they take, including those they fund or authorize, do not adversely affect Essential Fish Habitat (EFH). If a federal agency determines their activities or actions may adversely affect EFH, they must consult with NOAA Fisheries. The Gulf of Mexico and South Atlantic fishery management councils are responsible for identifying EFH for federally managed species in Florida (Gulf of Mexico Fishery Management Council, 2010; South Atlantic Fishery Management Council, 2020). See NOAA’s online essential fish habitat mapper to view maps for EFH (NOAA, 2020c).
- NOAA Fisheries defines an emergency as a situation involving an act of God, disasters, casualties, national defense or security emergencies, etc., and includes response activities that must be taken to prevent imminent loss of human life or property (NOAA, 2020a)
- Consultation during emergencies can be expedited so federal agencies can complete their critical missions in a timely manner while still providing protections to listed species and EFH. Steps to complete the emergency response consultation process are outlined in NOAA (2020a).
- Additional information on ESA and EFH consultation during non-emergencies can be found in NOAA (2020b) and NOAA (2019a), respectively

National Ocean Service

Office of National Marine Sanctuaries, Florida Keys National Marine Sanctuary (FKNMS)

- If a waterway debris removal project involves activities prohibited by FKNMS regulations or the project is likely to destroy, cause the loss of, or injure any sanctuary resource, it is the responsibility of the lead entity to coordinate with FKNMS prior to beginning debris removal work to ensure compliance with the National Marine Sanctuaries Act and Florida Keys National Marine Sanctuary and Protection Act

- Federal agency actions internal or external to a national marine sanctuary, including private activities authorized by licenses, leases, or permits, that are likely to destroy, cause the loss of, or injure any sanctuary resource are subject to consultation (16 U.S.C. § 1434(d))
- An agency or person may conduct actions that are prohibited by FKNMS regulations (15 C.F.R. § 922.163 or § 922.164) only if such activity is specifically authorized by a National Marine Sanctuary General Permit (15 C.F.R. § 922.166)
- For a map of FKNMS boundaries, see [Section 4.7](#)

U.S. Army Corps of Engineers (USACE), Jacksonville District

- USACE permit may be required for debris removal within waterways and wetlands if the activity involves dredging, the discharge of dredge or fill material, or involves structures or work impacting the navigability of a waterway. One or multiple permits may be needed depending on the scope of work to be conducted.
- Jacksonville District Regulatory Division has jurisdiction over the entire state and is geographically aligned into three permitting branches with 10 permitting offices (Figure 5)
- USACE, DEP, and WMDs have a joint permit application process
 - DEP or WMD serve as initial agency to which permit application should be submitted and will distribute an application to the appropriate USACE regulatory office if required
 - USACE and DEP or WMD will independently process the application, including separate requests for additional information and separate evaluation processes
 - Generally, USACE will not issue a permit until DEP or WMD issues the required state authorization
- Permits that may be required include:
 - **Nationwide Permit 3: Maintenance.** Authorizes repair, rehabilitation, or replacement structures or fills destroyed or damaged by storms, floods, fires, or other discrete events. This permit may be issued for removal or maintenance of culverts, sediments, or debris accumulated around outfalls, bridges, etc., in wetland areas.
 - **Nationwide Permit 22: Removal of Vessels.** Authorizes temporary structures or minor discharges of dredged or fill material required for the removal of wrecked, abandoned, or disabled vessels, or the removal of man-made obstructions to navigation
 - **Nationwide Permit 37: Emergency Watershed Protection and Rehabilitation.** Issued for work conducted under the Natural Resources Conservation Service's Emergency Watershed Protection program
 - **Nationwide Permit 38: Cleanup of Hazardous and Toxic Waste.** Issued for the containment, stabilization, or removal of hazardous or toxic waste materials that are performed, ordered, or sponsored by a government agency with legal or regulatory authority. Activities undertaken entirely on a Comprehensive Environmental Response, Compensation, and Liability Act (CERCLA) site are not required to obtain permits.
- In emergency situations, permitting procedures may be expedited and resource agency coordination (or completion of coordination/consultation) occurs "after the fact" as opposed to before a permit is issued. This may result in additional work by the applicant once the emergency and immediate threat has been mitigated.
- USACE designates an emergency as a situation which would result in an unacceptable hazard to life, a significant loss of property, or an immediate, unforeseen, and significant economic hardship if corrective action requiring a permit is not undertaken within a time

period less than the normal time needed to process the application under standard procedures (33 C.F.R. § 325.2(e)(4))

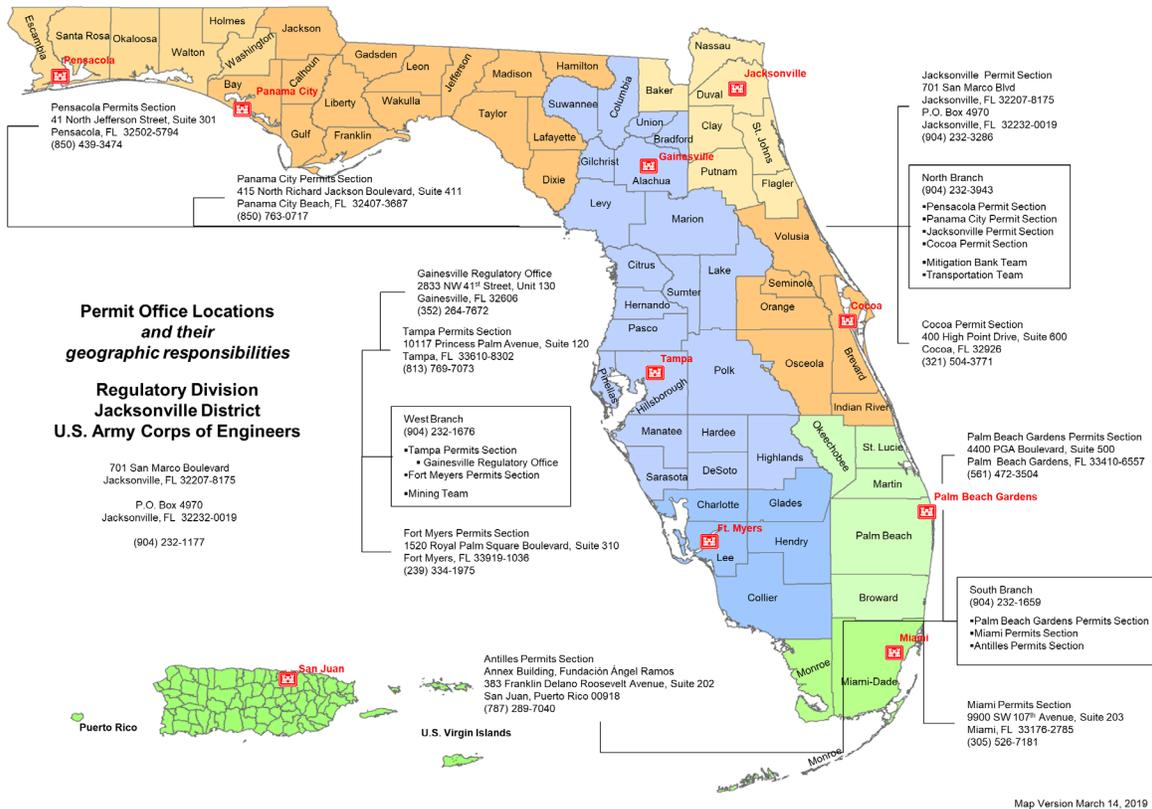


Figure 5. U.S. Army Corps of Engineers Jacksonville District permit office locations and their geographic responsibilities (U.S. Army Corps of Engineers, 2019).

U.S. Fish and Wildlife Service (USFWS) Ecological Services Program

- If a waterway debris removal project in Florida involves a federal agency (directly or through funding and/or issuance of a federal permit), it is the responsibility of the lead federal agency to coordinate with the appropriate USFWS Ecological Services Office (ESO) in Florida prior to beginning debris removal work to ensure compliance with ESA and the Coastal Barrier Resources Act (CBRA)
 - ESA directs all federal agencies to ensure the actions they take, including those they fund or authorize, do not adversely affect listed threatened or endangered species or critical habitat. Generally, USFWS manages land and freshwater species and certain marine species such as manatee, while NOAA Fisheries manages marine and anadromous species. If a federal agency determines their activities or actions may affect listed species or designated critical habitat—even if the effects are expected to be beneficial—they must consult with NOAA Fisheries or USFWS. See USFWS’s endangered species web page for an up-to-date Florida ESA-listed land and freshwater species list (U.S. Fish and Wildlife Service [USFWS], 2020).

- CBRA restricts federal expenditures and financial assistance that encourage development of coastal barriers so that damage to property, fish, wildlife, and other natural resources associated with the coastal barrier is minimized. The John H. Chafee Coastal Barrier Resources System (CBRS) is a collection of specific units of land and associated aquatic habitats that serve as barriers protecting the Atlantic, Gulf, and Great Lakes coasts. After a Stafford Act declaration, costs for debris removal and emergency protective measures in designated CBRS units may be eligible for reimbursement under FEMA's public assistance program provided the actions eliminate an immediate threat to lives, public health and safety or protect improved property. A map of CBRS units in Florida can be downloaded from USFWS (2019).
- For projects that do not involve federal permits or funding, USFWS consultation is not required, but is recommended. Harassing or harming ("taking") an endangered or threatened species or significantly modifying their habitat is still prohibited under ESA regardless of federal nexus involvement.
- USFWS has three ESO offices in Florida with geographic regions illustrated in Figure 6
- Reviews may be expedited in emergencies, and USFWS staff may embed in response teams
- Each debris removal project is reviewed individually unless USFWS prepares a programmatic consultation. Under a programmatic consultation, all parties agree on certain conservation measures that must be implemented. If a waterway debris removal project arises that does not fit the programmatic measures, then it must be reviewed individually.
- Generally, USFWS will provide BMPs that, when followed, provide necessary protections while allowing projects to go forward
- If the proposed waterway debris removal project will not impact listed threatened or endangered species, or if the federal consulting agency agrees to implement USFWS's recommendations, the consultation process is completed at the "informal" stage. However, if debris removal operations will adversely affect a listed species or critical habitat, the federal consulting agency must initiate a "formal" consultation, a process which typically ends with the issuance of a biological opinion by USFWS (or NOAA Fisheries, if the ESA-listed species affected is under NOAA Fisheries' purview).

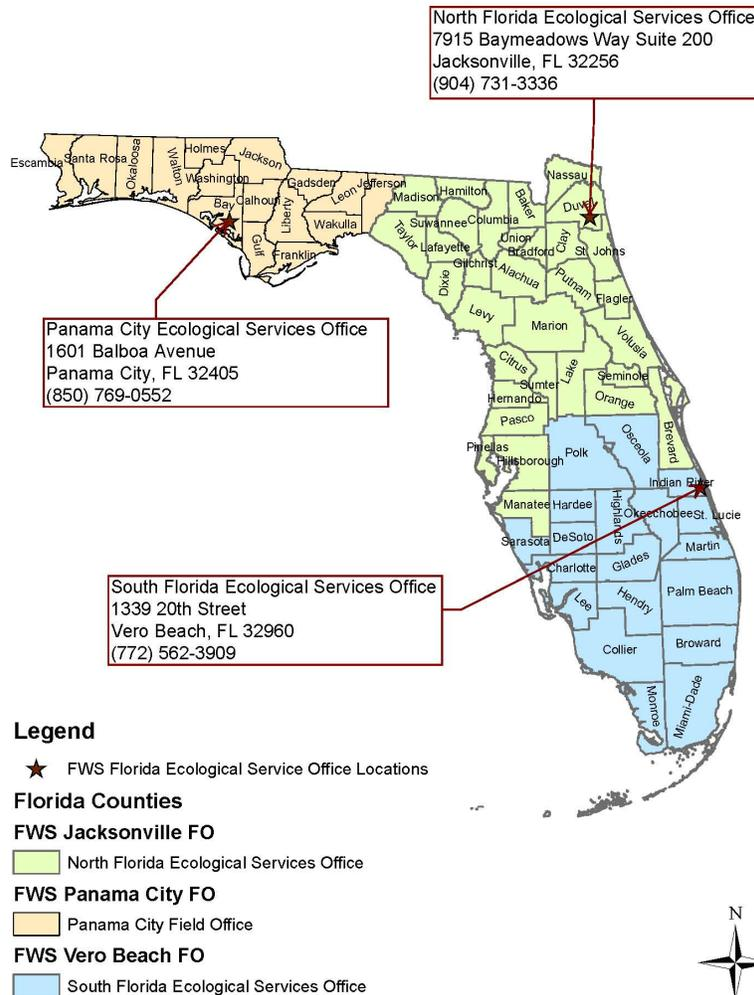


Figure 6. U.S. Fish and Wildlife Service Ecological Services Office locations and their geographic responsibilities.

5.3 Permitting and Compliance for Waterway Debris Removal in Florida Handout

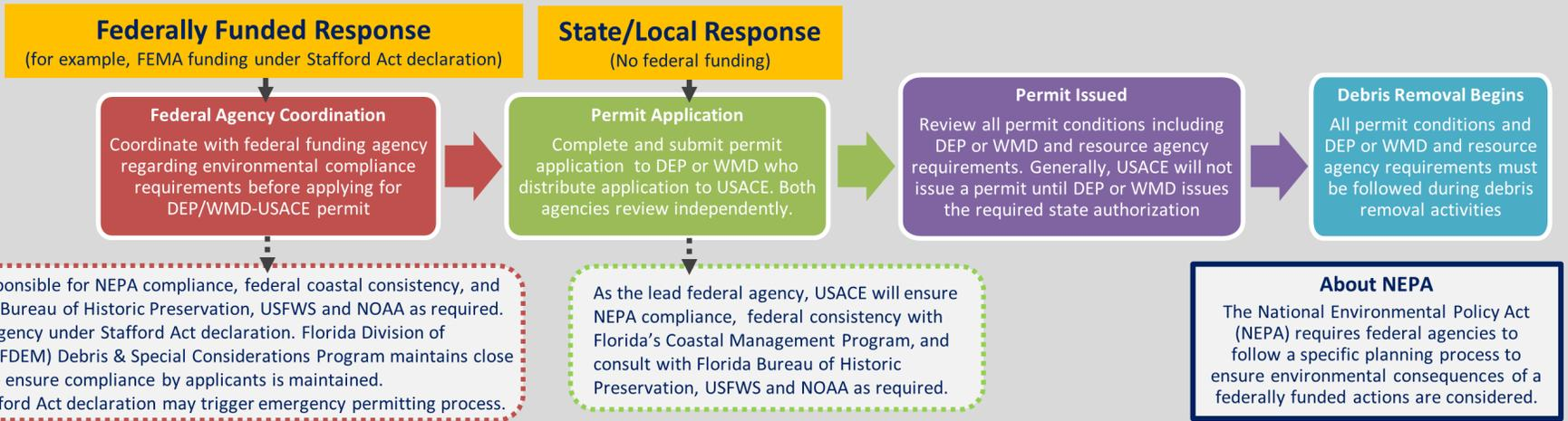
The “Permitting and Compliance for Waterway Debris Removal in Florida” handout on the following page synthesizes permitting and compliance requirements that must be met before waterway debris removal operations begin. The top portion of the handout outlines the process to follow to stay in compliance, while the bottom portion highlights specific state and federal agency requirements with general contact information.

For detailed information regarding individual state and federal agency requirements, see [Sections 5.1](#) and [5.2](#), respectively.

Permitting and Compliance for Waterway Debris Removal in Florida

- FL Department of Environmental Protection (DEP) permit may be required if debris removal involves alteration of surface water flows or is on or likely to affect natural sandy beaches. A separate state-owned submerged lands authorization may be needed if work is along navigable waters and extends past the mean high water line.
- U.S. Army Corps of Engineers (USACE) permit may be required for debris removal in waterways and wetlands if the activity involves dredging, the discharge of dredge or fill material, or involves structures or work impacting the navigability of a waterway. USACE, DEP and Water Management Districts (WMD) have a joint application process.
- The **lead federal agency** is responsible for compliance with National Environmental Policy Act (NEPA), federal coastal consistency and consulting with tribal and resource agencies including Florida Bureau of Historic Preservation, U.S. Fish and Wildlife Service (USFWS) and the National Oceanic and Atmospheric Administration (NOAA) as required.

Compliance process when permit is required



Agency Requirements and Contact Numbers

<p>Florida Department of Environmental Protection (DEP)</p> <p>Submerged Lands and Environmental Resource Coordination 850-245-8702</p> <p>Beaches, Inlets and Ports Program 850-245-8020</p>	<ul style="list-style-type: none"> DEP district offices, Water Management Districts (WMD) or delegated local governments serve as the initial agency to submit a permit application. DEP/WMD/local government distributes a copy to USACE and both agencies independently process application. <ul style="list-style-type: none"> Environmental Resource Program (ERP) permit required if debris removal alters surface water flows, such as dredging or filling State-owned submerged lands authorization required if debris removal is along navigable waters past mean high water line Joint Coastal Permit required if debris removal is on or likely to affect Florida's natural sandy beaches Permit not required to remove derelict vessel from state waters if best management practices are followed and environment in unharmed 	<p>U.S. Fish and Wildlife Service (USFWS)</p> <p>Panama City ESO 850-769-0552</p> <p>North Florida ESO 904-731-3336</p> <p>South Florida ESO 772-562-3909</p>	<ul style="list-style-type: none"> Consultation with local Ecological Services Office (ESO) required if waterway debris response involves Federal permits and/or funding (USACE permit, FEMA funding, etc.) to comply with: <ul style="list-style-type: none"> Endangered Species Act (ESA) to ensure actions do not adversely affect listed threatened or endangered species or critical habitat for land and freshwater species and certain marine species such as manatee. Coastal Barrier Resources Act to ensure actions do not encourage development on coastal barriers along the Gulf and Atlantic coasts.
<p>U.S. Army Corps of Engineers (USACE)</p> <p>Jacksonville District Regulatory Division 904-232-1177</p>	<ul style="list-style-type: none"> Permit(s) that may be required for removal work in waterways and wetlands <ul style="list-style-type: none"> NWP-3 Maintenance for removal/maintenance of culverts, sediments or debris accumulated around outfalls, bridges, etc. in wetland areas NWP-22 Removal of Vessels for removal of wrecked, abandoned, or disabled vessels or other man-made obstructions to navigation NWP-37 Emergency Watershed Protection & Rehabilitation for work done under NRCS's Emergency Watershed Protection program NWP-38 Cleanup Hazardous/Toxic Waste for containment, stabilization, or removal of hazardous or toxic waste not under CERCLA/NCP 	<p>National Oceanic and Atmospheric Administration (NOAA)</p> <p>National Marine Fisheries Service (NMFS) ESA: 727-824-5312 EFH: 727-551-5736</p> <p>Florida Keys National Marine Sanctuary (FKNMS) 305-797-7229</p>	<ul style="list-style-type: none"> NMFS: Consultation required if waterway debris response involves federal permits and/or funding (USACE permit, FEMA funding, etc.) to comply with: <ul style="list-style-type: none"> Endangered Species Act (ESA) to ensure actions do not adversely affect listed threatened or endangered marine species or critical habitat. Magnuson-Stevens Fisheries Conservation and Management Act to ensure actions do not adversely affect Essential Fish Habitat (EFH). FKNMS: Consultation required for federal actions internal or external to a national marine sanctuary, including private activities authorized by licenses, leases, or permits, that are likely to destroy, cause the loss of, or injure any sanctuary resources. FKNMS: General Permit or Letter of Authorization required for debris removal projects involving activities that are prohibited by FKNMS regulation or are likely to destroy, cause the loss of, or injure any sanctuary resource.
<p>Florida Department of State</p> <p>Bureau of Historic Preservation 850-245-6333</p>	<ul style="list-style-type: none"> Serves as the State Historic Preservation Office (SHPO) and ensures compliance with the National Historic Preservation Act. Consultation with State Historic Preservation Office required if waterway debris response involves federal permits and/or funding (USACE permit, FEMA funding, etc.) and has the potential to affect historic or cultural sites included in or eligible for the National Register of Historic Places. 	<p>Florida Division of Emergency Management (FDEM)</p> <p>Bureau of Recovery, Debris & Special Considerations Program 850-922-5914</p>	<ul style="list-style-type: none"> Maintain office in the Joint Field Office with FEMA's Environmental and Historic Preservation (EHP) section during Stafford Act declarations Assist both Public Assistance and Individual Assistance program with environmental and historic preservation compliance and maintain coordination with FEMA throughout the process of recovery.

6. Florida Waterway Debris Response Needs

Waterway debris response needs identified by stakeholders and associated recommendations are outlined below. Response challenges identified will serve as future points of discussion and action for the Florida waterway debris response community. Potential opportunities for addressing response needs include table-top activities to exercise this *Guide*, response exercises that incorporate debris scenarios, and coordination meetings associated with this document's formal review.

6.1 Response Challenges

The following response challenges have been reported by stakeholder agencies engaged in waterway debris response in Florida.

- After an acute waterway debris incident that does not result in a Presidential major disaster declaration, there are only limited funding sources for debris removal in state waters
- If a derelict vessel is in state waters and has the potential to release oil or hazardous material, USCG will remove pollution threats such as oil and batteries. However, USCG generally lacks the authority to remove the vessel itself. There is no dedicated federal funding for removal of ADVs.
- There is no established program or standing source of funds for removal of migrant vessels and associated debris in south Florida
- Local authorities may be unaware of reports to the National Response Center (NRC) even if they are capable of responding
- Requirements for an incident to qualify as an "emergency" differ among federal agencies responsible for permitting and environmental compliance, which can lead to confusion and delayed response
- County-level debris management plans do not always include information regarding waterway debris response and removal
- While FDEM's Geospatial Assessment Tool for Operations and Response (GATOR) is used to display geographic information when the state Emergency Operations Center (EOC) is activated, there is no established mechanism for coordinated mapping and data collection after acute waterway debris incidents that do not involve EOC activation
- Natural marine debris collection areas (convergence zones where marine debris naturally accumulates) have not been identified and mapped for the state of Florida
- While a relative marine debris risk analysis (for storm-generated anthropogenic debris) has been conducted for Florida's Gulf Coast, there is no analogous study for the Atlantic Coast (NOAA, 2013)

6.2 Recommended Actions

The following recommendations have been compiled based on stakeholder input to improve preparedness for response and recovery operations following an acute waterway debris incident in Florida. Recommended actions include funding and policy actions to address response challenges as well as data collection and research actions to meet pre-event data needs.

6.2.1 Funding and Policy

- Identify and establish a standing source(s) of funds for debris removal from public waterways in Florida to supplement existing programs and limited funding sources
- Establish partnerships with non-governmental organizations to assist with fundraising and contracting for debris removal in emergency situations
- Continue and expand coordination between USCG, FWC, and local agencies to have vessels removed after USCG has abated a pollution threat
- Establish an agreed upon consistent set of terminology and definitions among federal, state, and local government waterway debris response agencies. This includes inter-agency discussions regarding what constitutes an emergency among federal agencies responsible for permitting and environmental compliance.
- Work to develop and establish rapid response nationwide general permits to expedite the permitting process for emergency waterway debris removal
- Establish a state-wide list of pre-qualified emergency waterway debris removal and hydrographic survey contractors to supplement the Florida Emergency Supplier Network. This may include regional contractors and a registration list of local fishers for hire.
- Establish pre-event standing emergency waterway debris removal contracts
- Encourage the incorporation of waterway debris response and removal information into local debris management plans
- Disseminate information regarding the proper procedure to report acute waterway debris incidents in Florida, including when to call the State Watch Office. Note that marine incidents are already considered reportable incidents in the *State Watch Office* reporting guidelines (FDEM, 2015a).
- Compile and/or develop BMPs for debris removal and disseminate to stakeholders such as federal, state, and local governments; non-governmental organizations; debris removal contractors; and private property owners
- Develop an inter-agency communication plan for disseminating information during an acute waterway debris incident in Florida. Plan should clearly define stakeholder audiences, identify trusted spokespeople, and outline agency responsibilities.

6.2.2 Pre-event Data and Research

- Establish an agreed upon inter-agency mechanism for mapping and data collection after an acute waterway debris incident, possibly through the expanded use of FDEM's GATOR
- Use waterway debris distribution models and field data to identify and map natural collection points for the state of Florida—potentially in conjunction with oil spill response contingency planning
- Complete a relative marine debris risk analysis (for storm-generated anthropogenic debris) for Florida's Atlantic Coast (see NOAA, 2013 for Gulf Coast analysis)
- Continue to maintain the state's database application for marine law enforcement officers and local governments to monitor and track at-risk, abandoned, and derelict vessels
- Identify and prioritize key areas for waterway debris response based on an agreed-upon set of conditions such as ecological sensitivity, commercial use, recreational use, etc.
 - Note: USCG Sector Geographic Response Plans (GRP) and NOAA Environmental Sensitivity Index (ESI) maps contain information that could be of use for waterway debris response prioritization planning, including shoreline sensitivity, biological resources, and human use resources (FWC, n.d.)

- Note: See links below for the Area Contingency Plans (ACPs) and Geographic Response Plans (GRPs)
 - [Oil Spill related information](#)
 - [GRPs](#)
 - [ACPs](#)

6.3 Additional Resources

Barnea, N., Michel, J., Bray, B., Nixon, Z., Imahori, G., & Moegling, C. (2009). *Marine debris emergency response planning in the north-central Gulf of Mexico* (Technical Memorandum NOS-OR&R-31). Silver Spring, MD: National Oceanic and Atmospheric Administration. Retrieved from <https://marinedebris.noaa.gov/marine-debris-emergency-response-planning-north-central-gulf-mexico>

National Oceanic and Atmospheric Administration. (2014). *Best management practices for removal of debris from wetlands and other intertidal areas*. Retrieved from https://marinedebris.noaa.gov/sites/default/files/MDP_Debris_Removal_Intertidal_Areas.pdf

National Oceanic and Atmospheric Administration. (2021). [Web-based mapping tool of that assists responders in dealing with incidents that may adversely impact the environment]. *Environmental Response Management Application (ERMA): Gulf of Mexico*. Retrieved from <https://erma.noaa.gov/gulfofmexico/erma.html#/view=2778>

U.S. Environmental Protection Agency. (2020). [Web mapping tool of recovery facilities, recyclers, and landfills that manage disaster debris]. *Disaster debris recovery tool*. Retrieved from <https://epa.maps.arcgis.com/apps/webappviewer/index.html?id=2fec4eed18c140c8aa4bb0a74f207b65>

U.S. National Response Team. (2020). *Abandoned vessel authorities and best practices guidance*. Washington, DC: U.S. National Response Team. Retrieved from <https://nrt.org/sites/2/files/NRT%20Abandoned%20Vessel%20Authorities%20and%20Best%20Practices%20Guidance%20FINAL%2001JULY2020.pdf>

7. References

- Bureau of Ocean Energy Management. (n.d.). *Outer continental shelf*. Retrieved from <http://www.boem.gov/Outer-Continental-Shelf/>
- Federal Emergency Management Agency. (2007). *FEMA 325: Public assistance debris management guide*. Washington, DC: U.S. Government Printing Office. Retrieved from <http://www.fema.gov/pdf/government/grant/pa/demagde.pdf>
- Federal Emergency Management Agency. (2008). *Emergency support function annexes: Introduction*. Washington, DC: U.S. Government Printing Office. Retrieved from <https://www.fema.gov/pdf/emergency/nrf/nrf-annexes-all.pdf>
- Federal Emergency Management Agency. (2018). *Public assistance program and policy guide FP 104-009-2*. Washington, DC: U.S. Government Printing Office.
- Florida Department of Agriculture and Consumer Services. (2016). *Aquaculture best management practices manual*. Tallahassee, FL: Florida Department of Agriculture and Consumer Services, Division of Aquaculture. Retrieved from https://www.fdacs.gov/content/download/64045/file/BMP_Rule_and_Manual_FINAL.pdf
- Florida Department of Agriculture and Consumer Services. (2019). *Division of aquaculture*. Retrieved from <https://www.fdacs.gov/Divisions-Offices/Aquaculture>
- Florida Department of Environmental Protection. (n.d.-a). *Proprietary and regulatory authority*. Retrieved from http://publicfiles.dep.state.fl.us/dworm/slerp/erphelp/mergedProjects/erphelp/Subject_Discussions/Proprietary_and_Regulatory.htm
- Florida Department of Environmental Protection. (n.d.-b). *Welcome to DEP's environmental resource permitting help*. Retrieved from <http://publicfiles.dep.state.fl.us/dworm/slerp/erphelp/index.htm>
- Florida Department of Environmental Protection. (2018a). *Florida coastal management program guide*.
- Florida Department of Environmental Protection. (2018b). *Florida Department of Environmental Protection guidance for establishment, operation, and closure of disaster debris management sites (DDMS)*. Retrieved from https://floridadep.gov/sites/default/files/DDMS_Guidance_Sampling_Protocols_2018_0.pdf
- Florida Department of Environmental Protection. (2019a). *Environmental resource permitting coordination, assistance, portals*. Retrieved from <https://floridadep.gov/water/submerged-lands-environmental-resources-coordination/content/environmental-resource-permitting>
- Florida Department of Environmental Protection. (2019b). *Florida hurricane debris cleanup info*. Retrieved from <http://www.dep.state.fl.us/mainpage/em/debris.htm>
- Florida Department of Environmental Protection. (2019c). *Reportable incident*. Retrieved from http://www.dep.state.fl.us/oer/reportable_incident.htm

- Florida Department of Environmental Protection. (2019d). *Submerged lands management*. Retrieved from <https://floridadep.gov/lands/bureau-public-land-administration/content/submerged-lands-management>
- Florida Department of Environmental Protection. (2019e). *Submitting an ERP*. Retrieved from <http://www.dep.state.fl.us/water/wetlands/erp/>
- Florida Department of Environmental Protection. (2019f). *Water management districts*. Retrieved from <http://www.dep.state.fl.us/secretary/watman/>
- Florida Department of Environmental Protection. (2020a). *Beaches, inlets and ports program*. Retrieved from <https://floridadep.gov/rcp/beaches-inlets-ports>
- Florida Department of Environmental Protection. (2020b). *Bureau of public land administration*. Retrieved from <https://floridadep.gov/lands/bureau-public-land-administration>
- Florida Department of Environmental Protection. (2020c). *Districts*. Retrieved from <https://floridadep.gov/districts>
- Florida Department of Environmental Protection. (2020d). *Division of state lands*. Retrieved from <https://floridadep.gov/lands>
- Florida Department of Environmental Protection. (2020e). *Emergency response*. Retrieved from <https://floridadep.gov/dleer/oer>
- Florida Department of Environmental Protection. (2020f). *Federal consistency intergovernmental coordination and review*. Retrieved from <https://floridadep.gov/rcp/fcmp/content/federal-consistency-intergovernmental-coordination-and-review>
- Florida Department of Environmental Protection. (2020g). *Office of resilience and coastal protection*. Retrieved from <https://floridadep.gov/rcp>
- Florida Department of Environmental Protection. (2020h). *SEAFAN - The southeast Florida action network*. Retrieved from <https://floridadep.gov/rcp/coral/content/seafan-southeast-florida-action-network>
- Florida Department of Environmental Protection. (2020i). *Southeast Florida marine debris reporting and removal program*. Retrieved from <https://floridadep.gov/rcp/coral/content/southeast-florida-marine-debris-reporting-and-removal-program>
- Florida Department of Environmental Protection. (2020j). *Submerged lands and environmental resources coordination program*. Retrieved from <https://floridadep.gov/Water/Submerged-Lands-Environmental-Resources-Coordination>
- Florida Department of Environmental Protection & Florida Fish and Wildlife Conservation Commission. (n.d.). *Guidance for marine debris emergency response program*.
- Florida Department of Management Services. (2020). *Florida emergency networks*. Retrieved from https://www.dms.myflorida.com/business_operations/state_purchasing/florida_emergency_networks

- Florida Division of Emergency Management. (n.d.). [Web mapping tool for the display of geographic information to support emergency preparedness, operations and response]. *Geospatial assessment tool for operations and response*. Retrieved from <https://maps.floridadisaster.org/gator/map.html>
- Florida Division of Emergency Management. (2012). *Florida field operations guide: Florida's approach to all hazards incident management*. Retrieved from <https://www.floridadisaster.org/globalassets/importedpdfs/flfog.pdf>
- Florida Division of Emergency Management. (2015a). *State Watch Office guide*.
- Florida Division of Emergency Management. (2015b). *The Florida greenbook: Environmental and historic preservation compliance*. Tallahassee, FL: Florida Division of Emergency Management. Retrieved from <https://www.floridadisaster.org/globalassets/importedpdfs/flgreenbook.pdf>
- Florida Division of Emergency Management. (2018). *Enhanced state hazard mitigation plan*. Tallahassee, FL: Florida Division of Emergency Management. Retrieved from https://www.floridadisaster.org/globalassets/dem/mitigation/mitigate-fl--shmp/shmp-2018-full_final_approved.6.11.2018.pdf
- Florida Division of Emergency Management. (2020a). *County emergency management*. Retrieved from <https://www.floridadisaster.org/counties/>
- Florida Division of Emergency Management. (2020b). *State of Florida 2020 comprehensive emergency management plan*. Tallahassee, FL: Florida Division of Emergency Management. Retrieved from <https://www.floridadisaster.org/globalassets/cemp/2020-cemp/2020-state-cemp.pdf>
- Florida Fish and Wildlife Conservation Commission. (n.d.). [Web mapping application to display geographic response plan maps for U.S. Coast Guard District 7 and District 8]. *Oil spill planning & response map viewer*. Retrieved from <http://ocean.floridamarine.org/acpgrp/>
- Florida Fish and Wildlife Conservation Commission. (2012). *Florida's wildlife contingency plan for oil spill response*. Retrieved from <http://ocean.floridamarine.org/ACP/wcp/>
- Florida Fish and Wildlife Conservation Commission. (2020a). *At risk vessels*. Retrieved from <http://myfwc.com/boating/waterway/derelict-vessels/at-risk-vessels/>
- Florida Fish and Wildlife Conservation Commission. (2020b). *Derelict trap retrieval and debris removal program*. Retrieved from <http://myfwc.com/fishing/saltwater/trap-debris/>
- Florida Fish and Wildlife Conservation Commission. (2020c). *Law enforcement*. Retrieved from <http://myfwc.com/about/inside-fwc/le/>
- Florida Fish and Wildlife Conservation Commission. (2020d). *Waterway markers*. Retrieved from <http://myfwc.com/boating/waterway/markers/>
- Florida Fish and Wildlife Conservation Commission. (2020e). [Web mapping tool to monitor and track at-risk, abandoned and derelict vessels in Florida]. *Statewide at-risk and derelict vessel*

- map*. Retrieved from <https://public.myfwc.com/LE/ArrestNet/DerelictVessel/VesselMap.aspx>
- Florida Fish and Wildlife Conservation Commission. (2020f). *Wildlife conservation*. Retrieved from <http://myfwc.com/wildlifehabitats/imperiled/>
- Florida Inland Navigation District. (2016). *Welcome*. Retrieved from <http://www.aicw.org/>
- Florida Ports Council. (2020). *Florida seaports fast facts*. Retrieved from http://scdn.flaports.org/wp-content/uploads/01_01_20-Seaports-FastFacts.pdf
- Florida State Agricultural Response Team. (n.d.). *About us*. Retrieved from <https://flsart.org/aboutus/overview.jsp>
- Gulf of Mexico Fishery Management Council. (2010). *Essential fish habitat amendments*.
- National Aeronautics and Space Administration. (2018). *NPR 8715.5B Range flight safety program*. Retrieved from <https://nodis3.gsfc.nasa.gov/displayDir.cfm?t=NPR&c=8715&s=5B>
- National Oceanic and Atmospheric Administration. (2012). *State coastal zone boundaries*. Retrieved from <https://coast.noaa.gov/data/czm/media/StateCZBoundaries.pdf>
- National Oceanic and Atmospheric Administration. (2013). *Storm-generated marine debris risk modeling in the Gulf of Mexico*.
- National Oceanic and Atmospheric Administration. (2018). [Web mapping tool presents spatial land cover data used in the water quality section of the wetland benefits coastal county snapshot]. *Wetland benefits snapshot map*. Retrieved from <https://www.arcgis.com/home/item.html?id=f19a213e1a2248ec9f6d3863908bdce9>
- National Oceanic and Atmospheric Administration. (2019a). *Consultations for essential fish habitat*. Retrieved from <https://www.fisheries.noaa.gov/national/habitat-conservation/consultations-essential-fish-habitat>
- National Oceanic and Atmospheric Administration. (2019b). *Threatened and endangered species and critical habitats*. Retrieved from <https://www.fisheries.noaa.gov/southeast/consultations/threatened-and-endangered-species-and-critical-habitats>
- National Oceanic and Atmospheric Administration. (2020a). *Endangered Species Act emergency consultations in the Southeast*. Retrieved from http://sero.nmfs.noaa.gov/protected/resources/section_7/emergency_consultation/index.html
- National Oceanic and Atmospheric Administration. (2020b). *ESA section 7: Interagency consultation in the southeast United States*. Retrieved from <https://www.fisheries.noaa.gov/southeast/endangered-species-conservation/esa-section-7-interagency-consultation-southeast-united-states>
- National Oceanic and Atmospheric Administration. (2020c). *Essential fish habitat mapper*. Retrieved from <https://www.fisheries.noaa.gov/resource/map/essential-fish-habitat-mapper>

- National Oceanic and Atmospheric Administration. (2020d). *Marine debris program*. Retrieved from <http://marinedebris.noaa.gov/>
- National Oceanic and Atmospheric Administration. (2021). [Web-based mapping tool of that assists responders in dealing with incidents that may adversely impact the environment]. *Environmental Response Management Application (ERMA): Gulf of Mexico*. Retrieved from <https://erma.noaa.gov/gulfofmexico/erma.html#/view=2778>
- South Atlantic Fishery Management Council. (2020). *Mapping and GIS data*. Retrieved from <http://www.safmc.net/ecosystem-management/mapping-and-gis-data>
- U.S. Air Force Space Command. (2017). *Air Force Space Command Manual 91-710, Volume 2, Range Safety User Requirements Manual Volume 2 – Flight Safety Requirements*. Retrieved from <https://static.e-publishing.af.mil/production/1/ussf/publication/afspcman91-710v2/afspcman91-710v2.pdf>
- U.S. Army Corps of Engineers. (2010). *Debris removal from waterways field operations guide*.
- U.S. Army Corps of Engineers. (2019). *Map of regulatory offices*. Retrieved from <http://www.saj.usace.army.mil/Missions/Regulatory/OfficeLocations.aspx>
- U.S. Coast Guard. (2012a). *Florida Keys area contingency plan*. Key West, FL: U.S. Coast Guard. Retrieved from http://ocean.floridamarine.org/ACP/KWACP/Documents/ACP/Complete_FL_Keys_ACP.pdf
- U.S. Coast Guard. (2012b). *Northeast and eastern central Florida area contingency plan*. Jacksonville, FL: U.S. Coast Guard. Retrieved from http://ocean.floridamarine.org/acp/jaxacp/Documents/ACP/JAX_ACP_Complete_2012.pdf
- U.S. Coast Guard. (2014). *West central Florida area contingency plan*. St. Petersburg, FL: U.S. Coast Guard. Retrieved from http://ocean.floridamarine.org/acp/stpacp/Documents/ACP/USCG_Sector_St._Petersburg_2014_ACP.pdf
- U.S. Coast Guard. (2017). *Alabama, Mississippi, Northwest Florida coastal area contingency plan*. Mobile, AL: U.S. Coast Guard. Retrieved from https://ocean.floridamarine.org/ACP/MOBACP/Documents/ACP/2019_Mobile_ACP.pdf
- U.S. Coast Guard. (2018). *Southeast Florida area contingency plan*. Miami, FL: U.S. Coast Guard. Retrieved from http://ocean.floridamarine.org/ACP/MIAACP/Documents/ACP/SE_FL_ACP_Complete.pdf
- U.S. Department of Homeland Security. (2019). *National response framework, fourth edition*. Retrieved from https://www.fema.gov/sites/default/files/2020-04/NRF_FINALApproved_2011028.pdf
- U.S. Environmental Protection Agency. (2019). *National oil and hazardous substances pollution contingency plan (NCP) overview*. Retrieved from <http://www2.epa.gov/emergency-response/national-oil-and-hazardous-substances-pollution-contingency-plan-ncp-overview>

- U.S. Fish and Wildlife Service. (2019). *Coastal Barrier Resources System official CBRS maps*. Retrieved from <http://www.fws.gov/ecological-services/habitat-conservation/cbra/Maps/index.html>
- U.S. Fish and Wildlife Service. (2020). *Endangered species*. Retrieved from www.fws.gov/Endangered/
- U.S. National Response Team. (2020). *Abandoned vessel authorities and best practices guidance*. Washington, DC: U.S. National Response Team. Retrieved from <https://nrt.org/sites/2/files/NRT%20Abandoned%20Vessel%20Authorities%20and%20Best%20Practices%20Guidance%20FINAL%2001JULY2020.pdf>
- West Coast Inland Navigation District. (2019). *About*. Retrieved from <http://wcind.net/about/>

8. Appendices

8.1 Contact Information

State/Local Agencies

Agency	Division	Topic	Point of Contact	Phone	Email
County Emergency Management Agencies	-	-	See FDEM, 2020a at https://www.floridadisaster.org/counties/	-	-
Florida Department of Agriculture and Consumer Services (FDACS)	Division of Animal Industry	ESF 17 Animal and Agricultural Issues	LeiAnna Tucker	850-410-0920	Leianna.Tucker@FDACS.gov
			Benjamin Motes	850-321-9830	Benjamin.Motes@FDACS.gov
	Division of Aquaculture	Coordination	Portia Sapp	850-617-7600	Portia.Sapp@FDACS.gov
Florida Department of Environmental Protection (DEP)	Division of State Lands: Bureau of Public Land Administration	Planning and coordination	Brad Richardson	850-245-2563	Brad.Richardson@FloridaDEP.gov
	Division of State Lands: Submerged Lands Section	Determines state ownership of submerged coastal areas	Title and Land Records Section	850-245-2555	-
	Division of Waste Management: Solid Waste Section	Debris management and disposal	El Kromhout, Environmental Administrator	850-245-8744	Elizabeth.Kromhout@FloridaDEP.gov
	Division of Water Resource Management: Beaches, Inlets and Ports Program	Joint Coastal Permit	See DEP, 2020a at https://floridadep.gov/rcp/beaches-inlets-ports	850-245-8020	BIPP@FloridaDEP.gov
	Division of Water Resource Management: SLERC	ERP permit	See DEP, 2020c for District Offices at https://floridadep.gov/districts	850-245-8702	-
	Office of Resilience and Coastal Protection: Apalachicola NERR	Capability contact for equipment	Jason Garwood, Research Coordinator	850-670-7716	Jason.Garwood@FloridaDEP.gov
		Capability contact for IT support	Jennifer Harper, Manager	850-670-7716	Jennifer.Harper@FloridaDEP.gov
		Capability contact for IT support	Megan Lamb, Stewardship Coordinator	850-670-7709	Megan.Lamb@FloridaDEP.gov
	Office of Resilience and Coastal Protection: Coral Reef Conservation Program	Southeast Florida Marine Debris Reporting and Removal Program	Taylor Tucker, Reef Resilience Coordinator	561-681-6631	Taylor.Tucker@FloridaDEP.gov
			SEAFAN Hotline	866-770-SEFL (7335)	Coral@FloridaDEP.gov
Office of Resilience and Coastal Protection: FCMP	Marine debris rapid response coordination	Ann Lazar, Environmental Administrator	850-245-2168	Ann.Lazar@FloridaDEP.gov	
Office of Emergency Response (OER)	ESF 10 lead and capability contact	Sam Graves, Environmental Administrator, Emergency Coordinating Officer ESF 10	850-245-2875 (O) 850-274-7462 (C) 1-800-320-0519 (Emergency)	Samuel.A.Graves@FloridaDEP.gov	
Florida Department of State	Division of Historical Resources: Bureau of Historic Preservation	National Historic Preservation Act compliance	Timothy Parsons, Deputy State Historic Preservation Officer	850-245-6333	Timothy.Parsons@dos.myflorida.com
Florida Department of Transportation	-	ESF 3 lead	Irene Cabral, Emergency Coordination Officer	850-445-7111	Irene.Cabral@dot.state.fl.us

State Agencies Continued

Agency	Division	Topic	Point of Contact	Phone	Email
Florida Division of Emergency Management (FDEM)	-	Report hazardous material, marine, petroleum or weather incidents	State Watch Office	800-320-0519	-
	Recovery Bureau	Planning and coordination	Buck Dickinson, State Public Assistance Officer	850-591-4381	Frederick.Dickinson@em.myflorida.com
		Debris considerations	Debris and Special Considerations Program	850-922-5914	-
Florida Fish and Wildlife Conservation Commission (FWC)	Division of Habitat and Species Conservation	Marine debris rapid response coordination and capability contact	Kent Smith, Biological Administrator	850-617-9504	Kent.Smith@MyFWC.com
	Division of Law Enforcement	Boating and waterways: Derelict Vessel Program	Phil Horning, Derelict Vessel Program Administrator	850-617-9540	Phil.Horning@MyFWC.com
			Captain Travis Franklin, Waterway Management Unit Leader	850-617-9518	Travis.Franklin@MyFWC.com
		Agency marine debris coordination	Jennifer McGee, Marine Debris Program Administrator	850-727-3043	Jennifer.McGee@MyFWC.com
	Division of Marine Fisheries Management	Trap removal programs	Pamela Gruver	850-617-9624	Pamela.Gruver@MyFWC.com
	Fish and Wildlife Research Institute (FWRI)	Capability contact for technology, manpower/expertise, electronic equipment	Rene Baumstark, Information Science & Management Section Leader	727 502-4866	Rene.Baumstark@MyFWC.com
			Capability contact for sampling equipment, vessels, logistics	Leanne Flewelling, Deputy Director	727-502-4891
Pollution response, resources at risk, damage assessment			Timyn Rice, State Scientific Support Coordinator	727-502-4855 (O) 727-310-7368 (C)	Timyn.Rice@MyFWC.com
Water Management Districts (WMD)	Northwest Florida WMD	Permitting and compliance and response within WMD jurisdiction	-	850-539-5999	-
	South Florida WMD		-	561-686-8800	-
	Southwest Florida WMD		-	352-796-7211	-
	St. Johns River WMD		-	386-329-4500	-
	Suwannee River WMD		-	386-362-1001	-

Federal Agencies

Agency	Division	Topic	Point of Contact	Phone	Email
Bureau of Safety and Environmental Enforcement (BSEE)	Marine Trash and Debris Program	Planning and coordination	James Sinclair, Marine Ecologist	504-736-2789	James.Sinclair@bsee.gov
Federal Emergency Management Agency (FEMA)	Region IV	Funding following Presidential disaster declaration	Contact local Emergency Management Agency (see FDEM, 2020a)	-	-
		Technical expertise for removal operations and environmental, compliance, and permitting expertise	Scott Fletcher, Sr. Environmental Protection Specialist	202-322-3924 (C)	Scott.Fletcher@fema.dhs.gov
		Environmental and historic preservation	Rose Gutowski, Regional Unified Federal Review (UFR) Coordinator	202-655-8714 (C)	Rose.Gutowski@fema.dhs.gov

Federal Agencies Continued

Agency	Division	Topic	Point of Contact	Phone	Email
National Oceanic and Atmospheric Administration (NOAA)	National Marine Fisheries Service (NMFS or NOAA Fisheries)	Emergency ESA/EFH consultation	-	-	Nmfs.ser.emergency.consult@noaa.gov
		EFH information	Atlantic: Pace Wilber	843-568-4184	Pace.Wilber@noaa.gov
			Gulf: David Dale	727-551-5736	David.Dale@noaa.gov
			Gulf: Rusty Swafford	409-766-3699	Rusty.Swafford@noaa.gov
		ESA information	General Contact	727-824-5312	-
			Florida Keys and Caribbean: Melissa Alvarez	201-978-9075 (C)	Melissa.Alvarez@noaa.gov
	Joe Cavanaugh, Consultation Biologist		-	Joseph.Cavanaugh@noaa.gov	
	National Ocean Service, Florida Keys National Marine Sanctuary (FKNMS)	Response in FKNMS and capability contact	Lisa Symons, Regional Response Coordinator	305-434-9370	Lisa.Symons@noaa.gov
		Compliance consultation	Stephen Werndli, Enforcement Coordinator	305-797-7229 (C)	Stephen.Werndli@noaa.gov
	National Ocean Service, Office of Coast Survey	Navigation preparation and response	Nicolas Alvarado, Regional Navigation Manager - South Florida, Puerto Rico, U.S. Virgin Islands	202-253-9536 (C)	Florida.Navmanager@noaa.gov
National Ocean Service, Office of Response and Restoration	Marine debris planning and coordination	Ashley Hill, Florida Regional Coordinator	240-687-9434 (C)	Ashley.Hill@noaa.gov	
	Potential to release oil or hazardous substance	Brad Benggio, Scientific Support Coordinator for USCG District 7 and RRT IV	305-530-7925 (O) 206-375-5697 (24hr)	Brad.Benggio@noaa.gov	
		Adam Davis, Scientific Support Coordinator for USCG District 8 and backup for RRT IV	206-549-7759 (C) 206-526-4911 (24hr)	Adam.Davis@noaa.gov	
National Park Service (NPS)	-	Response on NPS-owned lands	Mark Frey, Chief, Science and Natural Resources Management Division	404-507-5704	Mark_Frey@nps.gov
			C. Anna Toline, Marine Scientist, Oceans Program Coordinator	843-518-1939	Catherine_Toline@nps.gov
Natural Resource Conservation Service (NRCS)	-	Emergency Watershed Protection (EWP) Program Information	Jason Strenth, State Conservation Engineer	352-338-9559 (O) 352-538-4892 (C)	Jason.Strenth@usda.gov
U.S. Air Force	-	Report launch/range debris in a waterway or shoreline	Patrick Command Post	321-494-7001	Cpost2@us.af.mil
U.S. Army Corps of Engineers (USACE)	Emergency Operations	Planning and coordination	Jacksonville District (Primary): Logan Wilkinson, Chief Emergency Management	904-232-1881	Logan.C.Wilkinson@usace.army.mil
			Mobile District (Support): Matt Tate	251-690-2241	Jacob.M.Tate@sam.usace.army.mil
	Navigation	Federally maintained waterway or channel	Jacksonville District: Trisston Brown	-	Trisston.Brown@usace.army.mil
			Mobile District: Nate Lovelace	251-694-3713	Nathan.D.Lovelace@usace.army.mil
<i>continued on next page</i>	Regulatory Program	Compliance and permitting expertise	Dale Beter	-	Dale.E.Beter@usace.army.mil
			Shawn Zinszer	-	Shawn.H.Zinszer@usace.army.mil
			Jacksonville District Regulatory Division	904-232-1177	-
			North Branch (Pensacola, Panama City, Jacksonville, Cocoa): Andy Kizlauskas, Chief	850-763-0717 x 8 904-304-9095 (C)	Andrew.A.Kizlauskas@usace.army.mil
South Branch (Palm Beach Gardens, Miami): Susan Kaynor			904-232-2517	Susan.R.Kaynor@usace.army.mil	

Federal Agencies Continued

Agency	Division	Topic	Point of Contact	Phone	Email	
<i>continued from previous page</i> U.S. Army Corps of Engineers (USACE)	Regulatory Program	Compliance and permitting expertise	West Branch (Gainesville, Tampa, Ft. Myers): Kelly Unger, Chief	904-232-1676	Kelly.E.Unger@usace.army.mil	
	-	Capability contact for remote sensing (UAS)	Brian Brodehl	904-232-3600	-	
		Capability contact for UAV/UAS	Mike Hensch	904-232-2665	-	
		Capability contact for environmental cleanup expertise	Bill Niemes	904-232-2815	-	
		Capability contact for equipment	Mark Shore	863-983-8101x236	-	
		Capability contact for NEPA	Eric Summa	904-232-1665	-	
U.S. Coast Guard (USCG)	-	Potential to release oil or hazardous substance	National Response Center (NRC)	800-424-8802	-	
		District 7	Planning and coordination	LTJG Andrew Garcia, RRT IV Coordinator	305-415-7072	Andrew.M.Garcia@uscg.mil
				Forest Willis, RRT IV Co-Chair	305-415-6676	Forest.A.Willis@uscg.mil
				Richard Lavigne, DRAT Supervisor	305-415-7138	Richard.J.Lavigne@uscg.mil
		Sector Key West capability contact	Sector Key West Command Center	305-292-8727	-	
	Sector Miami capability contact	Sector Miami Command Center	305-535-4472 305-535-4520	-		
	District 8	Planning and coordination	Dee Oos, Area Contingency Plan Program Manager	504-671-2233	Damara.A.Oos@uscg.mil	
			Mike Sams, Incident Management Preparedness Advisor	504-671-2234	Michael.K.Sams@uscg.mil	
			Adam Tyndale, Response Equipment Coordinator	504-671-2063	Adam.J.Tyndale@uscg.mil	
			District Response Advisory Team (DRAT) Supervisor	504-589-6225	-	
Sector Mobile capability contact			Sector Mobile: USCG Sector Mobile Command Center	251-441-6211	-	
U.S. Environmental Protection Agency (EPA)	Region IV	Potential to release oil or hazardous substance	National Response Center (NRC)	800-424-8802	-	
		Planning and coordination	Gary Andrew, RRT IV and ESF 10 Coordinator	678-733-1621	Andrew.Gary@epa.gov	
			Jose Negron, On-Scene Coordinator	404-562-8754	-	
			Chris Russell, On-Scene Coordinator	850-274-1575	Russell.Chris@epa.gov	
Capability contact	EPA Region IV Duty Officer	404-562-8700	-			
U.S. Fish and Wildlife Service (USFWS)	Ecological Service Program	Compliance and permitting expertise	Larry Williams, State Supervisor	772-469-4251	Larry_Williams@fws.gov	
			Gian Basili, Deputy State Supervisor	904-731-3079	Gianfranco_Basili@fws.gov	
			Karen Frutchet, Southeast Sea Turtle Coordinator	808-237-9032 (C)	Karen_Frutchet@fws.gov	
			North Florida Ecological Services Field Office	904-731-3336	FW4FLESRegs@fws.gov	
			Panama City Ecological Services Field Office	850-769-0552	FW4FLESRegs@fws.gov	
			South Florida Ecological Services Field Office	772-562-3909	FW4FLESRegs@fws.gov	
	National Wildlife Refuges	Response in Florida Keys NWR Complex	Steve Berger, Senior Federal Wildlife Officer	-	Steven_Berger@fws.gov	

Tribal Governments

Agency	Division	Topic	Point of Contact	Phone	Email
Miccosukee Tribe of Indians	-	Response on tribal lands	Billy Cypress, Chairman	305-223-8380	-
			Marla Poole	305-223-8380	Marlap@miccosukeetribe.com
			Beverly Tiger	305-223-8380	Beverlyt@miccosukeetribe.com
Seminole Tribe of Florida	-	Response on tribal lands	Marcellus Osceola Jr., Chairman	954-966-6300	Chairman@semtribe.com

8.2 Response Capabilities

Yes - In-house Capability		DEP	FDEM ⁵	FWC	BSEE ¹²	FEMA Region IV ¹³	NOAA	NRCS	USACE		USCG	U.S. EPA Region IV ³⁰	USFWS	
Contract (Cont) - Contracted Capability														
Technology	IT support during response (server/storage space for data and information sharing)	Yes ^{1,2}	-	Yes ⁷	-	-	-	-	Cont ¹⁷	Yes ¹⁸	-	Yes	-	
	Multi-beam sonar	-	-	Contract ⁷	-	-	Yes	-	Yes ¹⁷	Cont ¹⁸	-	Contract	-	
	Side scan sonar	-	-	Yes ^{7,8}	-	-	Yes	-	Yes ¹⁷	Cont ¹⁸	-	Contract	-	
	Single-beam sonar	-	-	Yes ^{7,8}	-	-	Yes	-	Yes ¹⁷	Cont ¹⁸	-	Contract	-	
	Remote sensing capabilities	-	-	Yes ^{7,9}	-	-	Yes	-	Yes ¹⁷	Cont ¹⁸	-	Contract	-	
Workforce/Expertise	Communication/public information expertise (dedicated spokesperson/Public Information Officer)	Yes ²	Yes	Yes ^{7,8}	-	-	Yes ¹⁴	-	Yes		-	Yes	-	
	Compliance and permitting expertise	Yes ^{2,3}	Yes	Yes ⁸	-	Yes	Yes	Yes	Yes		-	Yes	Yes	
	Data/information management capabilities	Yes ²	Yes	Yes ^{7,8}	-	-	Yes ¹⁴	-	Yes ¹⁸		-	Yes	-	
	Debris modeling expertise (transport, hindcasting, etc.)	-	-	Yes ⁸	-	-	Yes	-	Yes ¹⁸		-	Contract	-	
	Dedicated waterway/marine debris staff (responders, response team, regional coordination, etc.)	-	Yes ⁶	-	-	-	Yes	-	Yes ¹⁸		Yes	Yes	-	
	Dive support	Yes ²	Cont ³	-	Yes ⁸	-	-	Yes	-	Contract ¹⁷		Yes ²²	Contract	-
	Environmental expertise (location of sensitive areas, endangered species present, etc.)	Yes ^{2,3}	Yes	Yes ^{7,8}	Yes	Yes	Yes ^{14,15}	Yes	Yes		Yes	Yes	Yes	
	GIS mapping and plotting of imagery	Yes ²	Yes	Yes ^{7,8}	-	Yes	Yes	-	Yes ¹⁹		-	Yes	-	
	Hazardous substance and/or oiled debris expertise	Yes ^{2,3}	-	Yes ⁷	-	-	Yes	-	Yes ¹⁸		Yes	Yes	-	
	Incident Command System (ICS) trained staff	Yes ^{2,3}	Yes	Yes ^{7,8}	-	Yes	Yes	-	Yes		Yes	Yes	-	
	Technical expertise for removal operations (techniques, best management practices, etc.)	Yes ³	-	-	-	Yes	Yes	Yes	Cont ¹⁷	Yes ^{18,20}	Yes	Yes	-	
	Volunteer manpower	Yes ²	Yes	Yes ⁸	-	-	Yes ¹⁴	-	-		-	Yes	Yes	
Waterway management authority (law enforcement officers)	-	-	Yes ⁸	-	-	-	Contract ¹⁴	-	-		Yes	-	-	
Equipment	Aircraft	-	-	Yes ¹⁰	-	-	Yes	-	-		Yes	Contract	-	
	Barge, Self-loading barge	-	-	-	-	-	-	-	Yes ¹⁷	Cont ¹⁸	-	Contract	-	
	Boom	Contract ³	-	-	-	-	-	-	Yes ¹⁷	Cont ¹⁸	Contract ²³	Contract	-	
	Crane, Knuckleboom crane	-	-	-	-	-	-	-	Yes ¹⁷	Cont ¹⁸	-	Contract	-	
	Environmental clamshell dredge	-	-	-	-	-	-	-	Contract		-	Contract	-	
	Excavator	Contract ³	-	-	-	-	-	-	Yes ¹⁷	Cont ¹⁸	-	Contract	-	
	Remotely Operated Vehicle (ROV)	-	-	-	-	-	-	-	Yes		-	Contract	-	
	Sampling equipment	Yes ^{2,3}	-	Yes ^{7,8}	-	-	-	-	Contract ¹⁸		-	Yes	-	
	Unmanned Aerial Vehicle (UAV)/Surveillance drones	-	-	-	-	-	Yes	-	Yes		Yes ²⁴	Contract	-	
	Vessels	Yes ²	Cont ³	-	Yes ^{7,8}	-	-	Yes	-	Yes ¹⁷	Cont ¹⁸	Yes	Contract	Yes
	Other specialized equipment that cannot be readily procured immediately following a debris incident	-	-	-	Yes ^{7,11}	-	-	Yes ¹⁴	-	Contract ¹⁸		Yes	Contract	Yes

Yes - In-house Capability		DEP	FDEM ⁵	FWC	BSEE ¹²	FEMA Region IV ¹³	NOAA	NRCS	USACE	USCG	U.S. EPA Region IV ³⁰	USFWS
Contract (Cont) - Contracted Capability												
Logistics	Contracting: Contract authority and oversight capabilities	Yes ³	Yes	Yes ⁷	-	-	Yes	-	Cont ¹⁷ Yes ¹⁸	Yes ²⁵	Yes	-
	Contracting: Pre-approved removal contractors	Yes ³	-	-	-	-	-	-	Yes ¹⁸	Yes ²⁶	Yes	-
	Contracting: Pre-event contracts and staged agreements in place	-	-	-	-	-	-	-	Yes ¹⁸	Yes ²⁶	-	-
	Docks for wet storage of vessels	Yes ²	-	Yes ^{7,10}	-	-	Yes ¹⁴	-	-	Yes ²⁷	-	-
	Facility suitable for establishing an emergency operations center (EOC)	Yes ²	Yes	Yes ⁷	-	-	Yes	-	Yes	Yes	Contract	-
	Funding for waterway debris removal	Yes ³	-	Yes ¹⁰	-	-	Yes ¹⁶	Yes	Yes ²¹	Yes ²⁸	Yes	-
	Laboratory space	Yes ^{2,3}	-	Yes ⁷	-	-	-	-	Contract ¹⁸	-	Yes	-
	Pre-designated landfill/disposal sites	Contract ¹	-	-	-	-	-	-	-	-	-	-
	Research program established to analyze long-term trends, impacts, etc.	Yes ²	Yes	Yes ⁷	-	-	Yes	-	Yes ¹⁸	-	-	-
	Staging/Off-Loading: Land with water access to stage, offload debris (has not been evaluated for suitability or officially pre-designated)	Yes ²	-	Yes ¹⁰	-	-	Yes ¹⁴	-	-	-	-	-
	Staging/Off-Loading: Pre-designated staging, off-loading and special handling areas (already evaluated for suitability)	Yes ^{2,4}	-	Yes ¹⁰	-	-	-	-	-	Yes	-	-
	Staging area for dry storage of vessels	Yes ²	-	Yes ¹⁰	-	-	Yes	-	Yes ¹⁸	Yes ²⁹	-	Yes
	Other logistical support, including fuel, housing, food, etc.	Yes ²	Yes	-	-	-	-	-	-	-	Yes	-

Note: Each agency self-reported capabilities which could be used during waterway debris response in Florida. Agencies were asked to indicate whether capabilities were in-house or were contracted through a third party. Footnotes refer to additional information provided for a particular capability. While not included in this table, local jurisdictions may also possess capabilities listed above and should be included in all phases of response to maximize utilization of local expertise and resources.

- ¹DEP Solid Waste Section
- ²DEP Apalachicola National Estuarine Research Reserve
- ³DEP Office of Emergency Response (OER). Contracting authority for OER response/cleanup contracts only.
- ⁴DEP Solid Waste Section assists counties with identifying debris storage areas and pre-approves debris staging areas annually
- ⁵FDEM ESF lead contacts from other agencies may provide capabilities listed
- ⁶FDEM Debris staff may not always deploy to local events
- ⁷FWC Fish and Wildlife Research Institute (FWRI). Response would have to be of enough magnitude to warrant that FWRI move resources.
- ⁸FWC Division of Habitat and Species Conservation

- ⁹FWC Refers to post-processing of remote sensing
- ¹⁰FWC Division of Law Enforcement
- ¹¹FWC Refers to mobile response trailer with satellite communications and Wi-Fi
- ¹²BSEE BSEE may have other capabilities, but agency mission does not directly support debris response
- ¹³FEMA Capabilities contingent upon a Presidential major disaster declaration. FEMA capable of mission-assigning other federal support to increase capabilities. FEMA has interactive live collection and mapping capabilities and a template wet debris collector map for Region IV.
- ¹⁴NOAA Capability is particular to Florida Keys National Marine Sanctuary (FKNMS)
- ¹⁵NOAA Coordinates marine mammal and sea turtle stranding response and reviews proposed debris removal activities for compliance with ESA and Magnuson-Stevens Fisheries Conservation and Management Act
- ¹⁶NOAA Funding through grant program and possible Congressional supplemental funding
- ¹⁷USACE Jacksonville District
- ¹⁸USACE Mobile District
- ¹⁹USACE Have GIS cadre for response
- ²⁰USACE Have planning response teams
- ²¹USACE Funding in place for federal projects only
- ²²USCG Not typically used for waterway debris
- ²³USCG Small amounts of boom on hand but capable of using pre-event contracts for larger pollution events
- ²⁴USCG Not typically used for waterway debris
- ²⁵USCG USCG contracts only
- ²⁶USCG For pollution incidents only
- ²⁷USCG Limited space and suitable for larger vessels only
- ²⁸USCG Funding for pollution incidents only
- ²⁹USCG Limited space
- ³⁰EPA EPA routinely conducts removal operations of hazardous substances and oil, including debris. EPA resources would be tasked by the EPA personnel operating in the Unified Command or by EPA's Federal On-Scene Coordinator/Duty Officer in Region 4.

8.3 Coastal County Waterway Debris Information

County	Details
Brevard	Maintains continuing services contract with debris removal contractor for vessel removal from the beach and Intracoastal Waterway
Charlotte	County CEMP mentions debris removal and county has contract which includes debris removal from canals
Collier	Debris Management Plan includes information regarding public utilities handling debris, and county will conduct beach cleanups if needed
Lee	Have waterway debris removal contractors, and Debris Management Plan states county may notify federal agencies with authority to remove debris if it is outside county's jurisdiction
Manatee	County Debris Management Plan does mention waterway debris
Nassau	Waterborne debris is addressed in county Debris Management Plan as a special consideration
Pasco	Have debris contract with language to address waterway clearance
Volusia	County Debris Management Plan outlines agencies responsible for debris removal from canals, ditches, retention ponds and applicable waterways, as well as marine debris removal contractor information

Note: Data provided directly by counties or obtained by FDEM via phone survey in June-July 2015.

8.4 Select Agency Authorities

8.4.1 Local Government Authorities

- Classification; registration; fees and charges; surcharge; disposition of fees; fines; marine turtle stickers, Fla. Stat. § 328.72(15)
- Derelict vessels; relocation or removal from public waters, Fla. Stat. § 376.15
- Role of counties, municipalities, and local pollution control programs in permit processing; delegation, Fla. Stat. § 373.441
- *State of Florida Comprehensive Emergency Management Plan* (FDEM, 2020b), which includes a complete list of references and authorities

8.4.2 State Agency Authorities

- *State of Florida Comprehensive Emergency Management Plan* (FDEM, 2020b), which includes a complete list of references and authorities

Florida Department of Agriculture and Consumer Services (FDACS)

- Florida Aquaculture Policy Act, Fla. Stat. § 597

Florida Department of Environmental Protection (DEP)

- Coastal Zone Management Act of 1972, 16 U.S.C. § 1451 et seq.
- Delegation of Authority, Fla. Admin. Code R. 18-21.0051
- Environmental Control, Fla. Stat. § 403
- Pollution Discharge Prevention and Removal, Fla. Stat. § 376
- Role of counties, municipalities, and local pollution control programs in permit processing; delegation, Fla. Stat. § 373.441
- Sovereignty Submerged Lands Management, Fla. Admin. Code R. 18-21.002(1)
- Submerged Lands Act, 43 U.S.C. § 1301 et seq.

Florida Department of State

- National Historic Preservation Act, 16 U.S.C. § 470 et seq.

Florida Division of Emergency Management (FDEM)

- Robert T. Stafford Disaster Relief and Emergency Assistance Act, 42 U.S.C. § 5121 et seq.

Florida Fish and Wildlife Commission (FWC)

- Derelict vessels; relocation or removal from public waters, Fla. Stat. § 376.15
- Endangered Species Act, 16 U.S.C. § 1531 et seq.
- Florida Endangered and Threatened Species Act, Fla. Stat. § 379.2291
- Uniform waterway regulatory markers, Fla. Stat. § 327.41

Florida Inland Navigation District (FIND)

- Navigation Districts; Waterways Development, Fla. Stat. § 374

Water Management Districts (WMD)

- Delegation of Authority, Fla. Admin. Code R. 18-21.0051

- Role of counties, municipalities, and local pollution control programs in permit processing; delegation, Fla. Stat. § 373.441

West Coast Inland Navigation District (WCIND)

- Navigation Districts; Waterways Development, Fla. Stat. § 374

8.4.3 Federal Agency Authorities

Animal and Plant Health Inspection Service (APHIS)

- Animal Health Protection Act, 7 U.S.C. § 8301 et seq.
- Plant Protection Act, 7 U.S.C. § 7701 et seq.

Federal Emergency Management Agency (FEMA), Region IV

- Robert T. Stafford Disaster Relief and Emergency Assistance Act, 42 U.S.C. § 5121 et seq.
 - Debris Removal, 42 U.S.C. § 5173
 - Essential Assistance, 42 U.S.C. § 5170b
 - Federal Emergency Assistance, 42 U.S.C. § 5192

National Oceanic and Atmospheric Administration (NOAA)

- Coastal Zone Management Act of 1972, 16 U.S.C. § 1451 et seq.
- Endangered Species Act, 16 U.S.C. § 1531 et seq.
- Florida Keys National Marine Sanctuary and Protection Act, 16 U.S.C. § 1433 note
- Magnuson-Stevens Fishery Conservation and Management Act, 16 U.S.C. § 1801 et seq.
- Marine Debris Research, Prevention, and Reduction Act, 33 U.S.C. § 1951 et seq.
- Marine Mammal Protection Act of 1972, 16 U.S.C. § 1361 et seq.
- Marine Protection, Research, and Sanctuaries Act (Ocean Dumping Act), 33 U.S.C. § 1401 et seq.
- National Marine Sanctuaries Act, 16 U.S.C. § 1431 et seq.
- National Marine Sanctuary Program Regulations, 15 C.F.R. § 922

Natural Resource Conservation Service (NRCS)

- Emergency Watershed Protection Program, 7 C.F.R. § 624

U.S. Army Corps of Engineers (USACE), Mobile District and Jacksonville District

- Federal Water Pollution Control Act (commonly known as Clean Water Act) as amended by the Oil Pollution Act of 1990, 33 U.S.C. § 1251 et seq.
 - Permits for dredged or fill material (Section 404), 33 U.S.C. § 1344
- Permits for Structures or Work in or Affecting Navigable Waters of the United States, 33 C.F.R. § 322
- Rivers and Harbors Appropriation Act of 1899, 33 U.S.C. § 401 et seq.
 - Prohibits the unauthorized obstruction or alteration of any navigable water of the United States (Section 10), 33 U.S.C. § 403
 - Authorize USACE to remove sunken vessels or other obstructions from navigable waterways under emergency conditions (Sections 15, 19 and 20), 33 U.S.C. § 409, 414, 415
- Robert T. Stafford Disaster Relief and Emergency Assistance Act, 42 U.S.C. § 5121 et seq.
- Water Resources Development Act, 33 U.S.C. § 426m

U.S. Coast Guard (USCG), District 7 (Sectors St. Petersburg, Key West, Miami and Jacksonville) and District 8 (Sector Mobile)

- Abandoned Barge Act of 1992, 46 U.S.C. § 4701-4705
- Comprehensive Environmental Response, Compensation, and Liability Act (CERCLA), 42 U.S.C. § 9601 et seq.
- Federal Water Pollution Control Act (commonly known as Clean Water Act) as amended by the Oil Pollution Act of 1990, 33 U.S.C. § 1251 et seq.
- Marking of structures, sunken vessels and other obstructions, 33 C.F.R. § 64
- National Oil and Hazardous Substances Pollution Contingency Plan, 40 C.F.R. § 300
- Ports and Waterways Safety Act, 33 U.S.C. §1221 et seq.
- Saving life and property, 14 C.F.R. § 88

U.S. Environmental Protection Agency (EPA), Region IV

- Comprehensive Environmental Response, Compensation, and Liability Act (CERCLA), 42 U.S.C. § 9601 et seq.
- Federal Water Pollution Control Act (commonly known as Clean Water Act) as amended by the Oil Pollution Act of 1990, 33 U.S.C. § 1251 et seq.
- National Oil and Hazardous Substances Pollution Contingency Plan, 40 C.F.R. § 300

U.S. Fish and Wildlife Service (USFWS)

- Coastal Barrier Resources Act, 16 U.S.C. § 3501 et seq.
- Endangered Species Act, 16 U.S.C. § 1531 et seq.
- Fish and Wildlife Coordination Act, 16 U.S.C. § 661 et seq.

8.5 Florida Legislation Applicable to Waterway Debris Response

- Abandoned and derelict vessels; removal; penalty, Fla. Stat. § 823.11
- Distribution of certain proceeds, Fla. Stat. § 206.606
- Environmental Control, Fla. Stat. § 403
 - Comprehensive illegal dumping, litter, and marine debris control and prevention, Fla. Stat. § 403.41315
 - Management of Storm-Generated Debris, Fla. Stat. § 403.7071
- Environmental Resource Permitting, Fla. Admin. Code R. 62-330
 - Exempt Activities, Fla. Admin. Code R. 62-330.051(5)(g)
- Florida Aquatic Preserves, Fla. Admin. Code R. 18-20
- Florida Endangered and Threatened Species Act, Fla. Stat. § 379.2291
- Florida Fish and Wildlife Conservation Commission Grants Program, Fla. Admin. Code R. 68-1.003
- Jurisdiction over Navigable Waters, Fla. Stat. § 47.071
- Lost or Abandoned Property, Fla. Stat. § 705
 - Definitions, Fla. Stat. § 705.101
 - Reporting lost or abandoned property, Fla. Stat. § 705.102
 - Procedure for abandoned or lost property, Fla. Stat. § 705.103
 - Title to lost or abandoned property, Fla. Stat. § 705.104
- Navigation Districts; Waterways Development, Fla. Stat. § 374
 - Inland navigation districts; legislative intent, Fla. Stat. § 374.975
- Pollution Discharge Prevention and Removal, Fla. Stat. § 376
 - Florida Coastal Protection Trust Fund, Fla. Stat. § 376.11
 - Derelict vessels; removal from public waters, Fla. Stat. § 376.15
- Role of counties, municipalities, and local pollution control programs in permit processing, Fla. Stat. § 373.441
- Solid Waste Management Facilities, Fla. Admin. Code R. 62-701
- Sovereignty Submerged Lands Management, Fla. Admin. Code R. 18-21
 - Scope and Effective Date, Fla. Admin. Code R. 18-21.002
 - Definitions, Fla. Admin. Code R. 18-21.003
 - Delegation of Authority, Fla. Admin. Code R. 18-21.0051
- State boundaries, F.L. Const. art. II, § 1, pt. (a)
- Vessel Safety, Fla. Stat. § 327
 - Definitions, Fla. Stat. § 327.02
 - Uniform waterway regulatory markers, Fla. Stat. § 327.41
 - Marine Sanitation, Fla. Stat. § 327.53
 - Enforcement of this chapter and chapter 328, Fla. Stat. § 327.70
- Vessels: Title Certificates; Liens; Registration, Fla. Stat. § 328
 - Nonjudicial sale of vessels, Fla. Stat. § 328.17
 - Classification; registration; fees and charges; surcharge; disposition of fees; fines; marine turtle stickers – Distribution of Fees, Fla. Stat. § 328.72(15)



Gina M. Raimondo
United States Secretary of Commerce

Dr. Richard W. Spinrad
Under Secretary of Commerce for Oceans and Atmosphere
and NOAA Administrator

Nicole R. LeBoeuf
Assistant Administrator for Ocean Services
and Coastal Zone Management